

International Civil Aviation Organization

MIDANPIRG STEERING GROUP

Sixth Meeting (MSG/6) (Cairo, Egypt, 3 - 5 December 2018)

Agenda Item 5.3: Specific Air Navigation issues

ATM MATTERS

(Presented by the Secretariat)

SUMMARY

This paper presents some ATM matters through the review of ATM SG/3, ATM SG/4 and ANSIG/3 meetings outcomes, for consideration and/or endorsement by the meeting.

Action by the meeting is at paragraph 3.

REFERENCES

- ATM SG/3 Report
- ATM SG/4 Report
- ANSIG/3 Report

1. Introduction

- 1.1 The Third meeting of the the MIDANPIRG ATM Sub-Group (ATM SG/3) was held at the ICAO Middle East Office in Cairo, Egypt, from 22 to 25 May 2017.
- 1.2 The Fourth meeting of the MIDANPIRG ATM Sub-Group (ATM SG/4) was hosted by the Civil Aviation Regulatory Commission (CARC) Jordan, in Amman from 29 April to 2 May 2018.
- 1.3 The Third meeting of the Air Navigation Systems Implementation Group (ANSIG/3) was held at the ICAO Middle East Office in Cairo, Egypt, from 2 to 4 July 2018.

2. DISCUSSION

ATS Route Network

- 2.1 The ATM SG/4 meeting commended States and stakeholders for the excellent cooperation and their commitment to improve the ATS route network in the MID Region.
- 2.2 The ATM SG/4 meeting congratulated UAE and Sudan for the successful implementation of the new airspace restructuring project on 7 December 2017 within Emirates FIR and 26 April 2018 within Khartoum FIR.

- 2.3 The ATM SG/4 meeting recalled that the ATM SG/3 meeting recognized that the prefix "U" (Routes in Upper Airspace) has been misused, which is leading to confusion. In most cases, the limits of Upper ATS Routes are beyond the limits of the upper Airspaces, which are not clearly defined by some States.
- 2.4 Based on the discussions and the European experience, the ATM SG/4 meeting agreed that the prefix "U" be removed from route designators providing that the limits of the ATS routes be clearly published in the AIPs. The meeting recognized the need for the optimization of the route designators in the MID Region. Accordingly, the meeting agreed to the following Draft Conclusion:

Why	To optimize the route designators in the MID Region
What	Removal of prefix "U" from Table ATM II-MID-1 — MID Region ATS Route Network and States AIPs.
Who	ICAO MID Office / States
When	Dec 2020

DRAFT CONCLUSION 4/2: REMOVAL OF PREFIX "U" WITH ROUTE DESIGNATORS

That,

- a) States take necessary measures to remove the prefix "U" from the route designators published in their AIPs; and
- b) support the MID Office to optimize the use of route designators in the MID Region.

ICAO International Codes and Route Designators (ICARD)

- 2.5 The meeting may wish to recall that the following issues related to ICARD/5LNCs were addressed by the ATM and AIM Sub-Groups:
 - Publication in National AIPs of 5LNCs, which have not been registered in ICARD;
 - 5LNCs duplicates (5LNCs used in more than one State);
 - Sound-like proximity;
 - 5LNCs registered in ICARD but not used;
 - Increasing demand of 5LNCs for terminal use (SIDs, STARs, IAPs);
 - Shortage of available 5LNCs for allocation;
 - Coordination of 5LNCs used as FIR BDRY with the neighboring States; and
 - ICARD system/platform issues.
- 2.6 The meeting may wish to note that ICAO has launched a new ICARD platform in March 2017 to resolve the issues faced with the old ICARD system. The meeting noted that the new system is more user-friendly with improved database, menus and functions, including the MAP function.
- 2.7 The ATM SG/3 meeting recalled that a Deficiency is a situation where a facility, service or procedure does not comply with a regional air navigation plan approved by the Council, or with related ICAO Standards and Recommended Practices, and which situation has a negative impact on the safety, regularity and/or efficiency of international civil aviation.

- 2.8 The ATM SG/3 meeting underlined the need to use the alphanumeric codes for terminal airspace in accordance with PANS-OPS (Doc 8168) provisions and agreed to mandate the use of ICARD as the only mean for managing 5LNCs through the amendment of the MID eANP.
- 2.9 Based on the above, the ATM SG/3 meeting agreed to the following Draft Decision and Draft Conclusion that were supported by the AIM SG/4 and ATM SG/4 meetings:

Why	To mandate the use of ICARD as the only mean for managing 5LNCs in the MID Region
What	Amendment of the MID ANP Volume II-Part IV"
Who	ICAO MID Office / States
When	March 2019 (PfA)/Continuous

DRAFT DECISION 3/2: 5LNCS/ICARD REGIONAL REQUIREMENTS

That, the Secretariat develop a draft Proposal for Amendment to the MID eANP Volume II-Specific Regional Requirements to mandate the use of ICARD as the only means for managing 5LNCs; and the alphanumeric codes for terminal airspace, in accordance with PANS-OPS (Doc 8168) provisions.

Why	To resolve ICARD issues
What	Actions to be taken by States to address the issues in bullet a)
Who	ICAO MID Office/States/Users
When	Dec 2019

DRAFT CONCLUSION 3/3: ICARD ISSUES

That,

- a) States be urged to take necessary actions on the resolution of the issues related to ICARD/5LNCs, including:
 - i. registration of all 5LNCs published in AIP into ICARD;
 - ii. 5LNCs duplicates;
 - iii. Non-ICAO codes;
 - iv. sound-like proximity;
 - v. release of unused registered 5LNCs; and
 - vi. use of Alphanumeric codes for terminal airspace, in accordance with PANS-OPS (Doc 8168) provisions.
- b) Users (IATA, IFALPA, Jeppesen, etc.) are invited to report issues related to ICARD/5LNCs in the MID Region to the ICAO MID Office; and
- c) an air navigation deficiency be filed against those States that are not complying with Annex 11 and Doc 8168 provisions related to 5LNCs.

MID Route Development Working Group (RDWG) Activities

2.10 The ATM SG/4 meeting recalled that MIDANPIRG/16, through Decision 16/17, established the MID RDWG. The Terms of Reference (ToRs) of the RDWG at **Appendix A** were developed by the ATM SG/3 meeting through the following Draft Decision:

Why	To enhance the regional ATS route network
What	Terms of Reference of RDWG
Who	MSG/6
When	Dec 2018

DRAFT DECISION 3/3: TERMS OF REFERENCE OF THE MID ROUTE DEVELOPMENT WORKING GROUP (MID RDWG)

That, the MID RDWG Terms of Reference at Appendix A are endorsed.

2.11 The ATM SG/4 meeting was apprised of the RDWG activities aiming to improve the ATS Route Network. The meeting commended the work of the RDWG in particular related to the development of the new MID Region ATS Route Catalogue, which was reviewed and endorsed by the meeting. Accordingly, the meeting agreed to the following Draft Conclusion:

Why	To improve the MID Region ATS Route Catalogue						
What	Revised version of the MID Region ATS Route Catalogue						
Who	MSG/6						
When	Dec 2018						

DRAFT CONCLUSION 4/4: MID REGION ATS ROUTE CATALOGUE

That,

- a) the MID Region ATS Route Catalogue at **Appendix B** is endorsed and to be published on the ICAO MID and IATA MENA websites; and
- b) IATA is responsible to maintain the Catalogue up-to-date through the agreed process and the MID RDWG framework.
- 2.12 Taking into consideration that several efforts are taking place to improve the ATS Route Network at national and cross-border levels, the ATM SG/4 meeting invited States to use the MID RDWG as a platform to facilitate coordination.

Contingency Planning

2.13 The ATM SG/4 meeting commended States and Stakeholders for their commitment and excellent cooperation that ensured the success of the CCT framework. The following challenges were highlighted:

- the MID Region ATM Contingency Plan was developed and has been implemented with very limited resources;
- coordination and sharing of information are carried out through emails, teleconferences, phone calls; etc.; an online tool/platform would be required; and
- budget and time constraints do not allow for required face-to-face meetings and in particular for the unplanned ones.
- 2.14 The ATM Sg/4 meeting noted that some of the world's largest carriers along with many international carriers operating within close proximity to each other at international hubs in the MID Region, during periods of disruption, including weather or ATC capacity limitations often lead to significant delays, diversion and unprecedented levels of airborne holding. This would require the development of a Demand Versus Capacity management program during periods of disruption to be published by States, as applicable.
- 2.15 The ATM SG/4 meeting recalled the ATM SG/3 meeting Draft Decision 3/4 related to the establishment of MID ATM Contingency Plan Action Group to carry out a comprehensive review of the MID Region ATM Contingency Plan (MID Doc 003), taking into consideration the experience gained, the latest developments, and to include in the revised version measures and procedures enabling the CCTs to deal with airports and airspace disruptions due to weather or other factors in a timely and effective manner. The meeting agreed that the Action Group be composed of the ATM SG Chairpersons (Bahrain and Qatar), experts from Iran, Iraq, Kuwait, Saudi Arabia, UAE, AACO, IATA and ICAO.
- 2.16 Based on the above, the following Draft Decision is proposed for endorsement by the meeting replacing ATM SG/3 Decision 3/4

Why	To carry out a comprehensive review of the MID Region ATM Contingency Plan (MID Doc 003)
What	Establishment of the MID ATM Contingency Plan Action Group
Who	MSG/6
When	Dec 2018

Draft Decision 6/x: MID ATM Contingency Plan Action Group

That, the MID ATM Contingency Plan Action Group, composed of the ATM SG Chairpersons (Bahrain and Qatar), experts from Iran, Iraq, Kuwait, Saudi Arabia, UAE, AACO, IATA and ICAO, be established to carry out a comprehensive review of the MID Region ATM Contingency Plan (MID Doc 003).

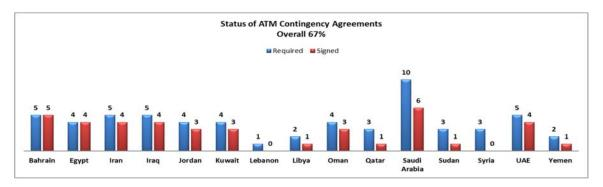
- 2.17 Taking into consideration that the signature of contingency agreements is a regional requirement in the MID Region and it is not mandated in the adjacent Regions, the ATM SG/4 meeting agreed that the signature of the contingency agreements with ACCs of the States at the interfaces with the ICAO MID Region be considered as "recommended" and not mandatory. Therefore, the meeting agreed through ATM SG/4 Draft Conclusion 4/9 that the deficiencies reported against the States at the interfaces for non-signature of contingency agreements should be removed.
- 2.18 The meeting may wish to note that the above requirement should be reflected in the MID ANP, Volume II Part IV under Specific Regional Requirements. Accordingly, the meeting is invited to consider the following Draft Conclusion

Why	To amend the regional requirements for Contingency Agreements and the reported deficiencies in MANDD
What	Amend the MID ANP and MANDD
Who	ICAO MID Office/States
When	March2019

DRAFT CONCLUSION 6/X: DEFICIENCIES RELATED TO THE NON-SIGNATURE
OF CONTINGENCY AGREEMENTS WITH STATES AT
THE INTERFACE WITH ICAO MID REGION

That,

- a) the MID ANP Volume II-Part IV (ATM) be amended to reflect the regional requirements related to the signature of ATM Contingency Agreements; and
- b) the deficiencies related to the non-signature of contingency agreements with the States at the interfaces with the ICAO MID Region be removed.
- 2.19 Based on the above, the status of signed contingency agreements between adjacent ACCs is reflected in the **Graph** below:



AIDC/OLDI

- 2.20 The ATM SG/4 meeting reviewed the status of implementation of AIDC/OLDI in the MID Region and noted with concern that the level of implementation is still far beyond the acceptable level.
- 2.21 The ICAO MID Office circulated a Questionnaire to identify the challenges impeding the implementation. Based on the received replies, the following challenges have been identified:
 - adjacent State(s) not ready to implement AIDC/OLDI;
 - no response from adjacent State(s);
 - ATM system does not support AIDC/OLDI as reported by two (2) States; and
 - technical problems; and
 - No common protocol supported by all ATM systems in the MID Region (Incompatibilities issues)
- 2.22 The ATM SG/4 meeting noted that, based on above challenges, the CNS SG/8 meeting agreed to the following actions/recommendations:

- ICAO MID Office to coordinate with Paris Office regarding Beirut Nicosia and Cairo– Nicosia OLDI connections;
- States that do not have AIDC/OLDI capability are urged to plan for an upgrade of their systems as soon as possible; and
- States that need assistance (Jordan, Lebanon and Yemen) are invited to visit Muscat Centre (including Simulator) on 3-4 September 2018, as Oman offered to share their AIDC/OLDI experience with other States;
- 2.23 In connection with the above, Oman organized 2-day AIDC/OLDI familiarization workshop, from 4 to 5 September 2018 to assist Jordan establishing AIDC/OLDI connections.
- 2.24 It was recognized that the implementation of AIDC/OLDI would improve significantly the coordination process and would reduce the amount of coordination failures between ACCs, which has been identified as a major long-standing issue by the MIDRMA Board. Consequently, the implementation of AIDC/OLDI would enhance safety and reduce ATC workload.
- 2.25 The ATM SG/4 meeting noted with appreciation that Bahrain and UAE implemented OLDI on 2 July 2017 and Muscat and UAE on 12 March 2018. Bahrain and UAE shared their experience highlighting the advantages and the benefits gained from the OLDI connections. UAE informed the meeting that a reduction in coordination failures by 60% between 2010 and 2017 was achieved which directly contributes to the enhancement of safety.
- 2.26 The ATM SG/4 meeting urged States to initiate communication for AIDC/OLDI connections taking into consideration other States' experiences and use the guidance provided in the MID Doc 006 available on the ICAO MID Website.
- Based on the above, the ATM SG/4 meeting discussed the Secretariat's proposal to mandate the implementation of AIDC/OLDI through the inclusion of the requirement in the MID ANP Volume II Part IV-ATM under Specific Regional Requirements, based on a phased approach taking into consideration the situation in some States (Applicability area should be defined). Moreover, the meeting agreed in principal with the proposal to amend the Indicator and Supporting Metric of the ASBU B0-FICE related to AIDC/OLDI. Accordingly, the meeting requested the Secretariat in consultation with the ATM SG Chairpersons to present the required changes to the ANSIG/3 meeting (Cairo, Egypt, 3-5 July 2018).
- 2.28 The ANSIG/3 meeting noted that, based on the recommendation from the ATM SG/4 meeting, the applicability area for the AIDC/OLDI has been defined as at **Appendix C**. The meeting agreed that a requirement for AIDC/OLDI implementation (priority 1 interconnections) should be included in the MID eANP Volume II Part IV-ATM, under Specific Regional Requirements.
- 2.29 Based on the above, the ANSIG/3 meeting agreed to following Draft Conclusion:

Why	To mandate AIDC/OLDI implementation as per applicability area (priority 1 interconnections)
What	PfA to the MID ANP Volume II - Part IV
Who	ICAO MID Office/States
When	March2019

DRAFT CONCLUSION 3/6: PFA TO THE MID eANP VOLUME II – ATM PART

That, a Proposal for Amendment to the MID eANP Volumes II – Part IV-ATM related to the requirement for AIDC/OLDI implementation (priority 1 interconnections) be processed in accordance with the standard procedure for amendment.

SSR Codes Issues at the EUR/MID Interface

- 2.30 The meeting may wish to recall that the Secondary Surveillance Radar (SSR) Code in the MID Region are managed through the MID SSR Code Management Plan (CMP), which was developed based on the study carried out by EUROCONTROL on the MID Regional traffic patterns for the month of June 2009. The meeting recognized the need to review the initial study from 2009 in the future, taking into consideration the expected traffic growth.
- 2.31 The ATM SG/3 meeting noted that the ICAO Paris Office and EUROCONTROL approached ICAO MID Office concerning the interference of SSR Codes used by States at the interface between the ICAO EUR and MID Regions, in particular the Codes Series used by Greece, Libya and Malta.
- 2.32 In order to resolve the issue, the meeting agreed to change the Transit SSR Series allocated to Libya from A2001-2077 to A7100-7177. The meeting also agreed to allocate the Domestic Code Series 2300-2377 to Qatar.
- 2.33 Based on the above, the meeting is invited to consider the following Draft Conclusion emanating from the ATM SG/3:

Why	To resolve SSR Codes interference at the interface with Europe
What	PfA to the MID ANP Volume II - Part IV and Revised version of the SSR CMP
Who	ICAO MID Office/States
When	March2019 (PfA) / Dec 2018 (SSR CMP)

DRAFT CONCLUSION 6/8: AMENDMENT OF THE MID SSR CMP AND MID ANP VOLUME II – TABLE ATM II-MID-2

That,

- a) ICAO process a Proposal for Amendment of the MID ANP Volume II-Table ATM II-MID-2 MID SSR Code Allocation List, to reflect the changes at **Appendix D**; and
- b) the revised version of MID SSR CMP (MID Doc 005) at Appendix E is endorsed.

3. ACTION BY THE MEETING

3.1 The meeting is invited to endorse the proposed Draft Decisions and Conclusions.

APPENDIX A

MID RDWG Scope, Terms of Reference, Composition, and Working Procedures

SCOPE:

The MID Route Development Working Group (RDWG) works on matters related to ATS route planning and implementation in the Middle East Region.

In order to achieve its mandate, The RDWG builds on previous work aiming at enhancing the regional ATS route network, including but not limited to: MIDRAR, CNS/ATM study, work of the Advanced Interregional ATS Routes Development Task Force (AIRARD TF), work of the Middle East ATM Enhancement Programme (MAEP), work of ICAO ARN Task Force, etc.

TERMS OF REFERENCE:

- 1. Based on airspace users' needs and in coordination with stakeholders (States, Regional and International Organizations, and other ICAO Regions), identify requirements and improvements for achieving and maintaining an efficient ATS route network in the MID Region.
- 2. Recommend measures and support the ATM SG in the development and maintenance of working procedures to plan and implement requirements/improvements to the MID ATS route network.
- 3. Facilitate the implementation of agreed ATS routes by engaging concerned parties including the Military Authorities.
- 4. In coordination with the MIDRMA, carry out safety assessment of the proposed changes to the ATS route network.
- 5. Support the implementation of the approved amendments to the ATS route network and MID ANP;
- 6. Coordinate and support implementation of the ATS routes over the high seas;
- 7. Address inter-regional ATS routes improvements with adjacent ICAO Regions, through the AIRARD Task Force, RDGE, AAMA SCM etc.
- 8. Report, regularly, to the ATM Sub Group and to MAEP Board the work progress of the RDWG.

COMPOSITION:

The RDWG will be composed of:

- a) experts nominated by Middle East States from both Civil Aviation and Military Authorities;
- b) Concerned Regional and International Organizations; and
- c) Other representatives from adjacent States and Organizations as required.

In addition, the RDWG will have a core team composed of AACO, IATA and ICAO. The core team will be responsible for developing the activities of the RDWG through effective coordination between airspace users and RDWG members.

WORKING PROCEDURES:

The RDWG will meet as required and under the format of Task Forces gathering concerned States and stakeholders to carry its work, with the following work procedures:

- The Core Team will coordinate users' requirements based on trunk routes and city-pair priorities.
- For each set of requirements, concerned airspace users will submit proposals which will be communicated to the concerned States for review.
- Coordination will be carried out with concerned State(s) through correspondence and teleconferences and, if required, face-to-face meetings with stakeholders on case-by-case basis.
- The Core Team will continue to follow up with concerned States to ensure implementation of the agreed proposals and their migration to the MID ANP.
- The Core Team will follow-up with the concerned State(s) and air operators the conduct of post implementation review of the implemented ATS route improvements, to assess the impact and estimate the benefit accrued from the implementation.

.____



International Civil Aviation Organization Middle East Region

Route Catalogue

Edition May 2018

I. Introduction

- The Middle East Route Catalogue was approved by MIDANPIRG/11 meeting (Cairo, Egypt 9-13
 February 2009) developed within the context of the ARN TF, as an ATS route development/planning
 tool. It was agreed that the Catalogue should contain a list of ATS route proposals that have been agreed
 within the framework of the ATM SG that did not reach a level of maturity to be moved to the MID Air
 Navigation Plan.
- 2. The sixteenth meeting of the MID Air Navigation Planning and Implementation Regional Group (MIDANPIRG/16, Kuwait, 13-16 February 2016), under decision 16/17, established the ICAO MID ATS Route Development Working Group (RDWG) under the ICAO ATM Sub-Group. The RDWG mandate is to be a platform for all stakeholders to discuss and implement enhancements to the MID ATS Route Network.
- Recognizing the value of a consolidated reference document for the regional ATS routes, the RDWG
 decided to maintain the Middle East Route Catalogue as the primary repository for proposals emanating
 from States and/or airspace users. The Route Catalogue will be maintained by IATA MENA in close
 collaboration with the RDWG Core Team.
- 4. Any State or airspace user which identifies a need for a new route requirement to be included in the catalogue or to change an existing route contained in the catalogue, may submit respectively an amendment proposal to the ICAO MID Office or IATA MENA. The RDWG will periodically survey concerned stakeholders for new/amended requirements to be added/amended in the Route Catalogue.
- IATA MENA, will keep the Route Catalogue up-to date as proposals are added or amended. The Route Catalogue will be posted on IATA MENA and ICAO MID websites and presented to the ATM SG meeting or other relevant meetings.

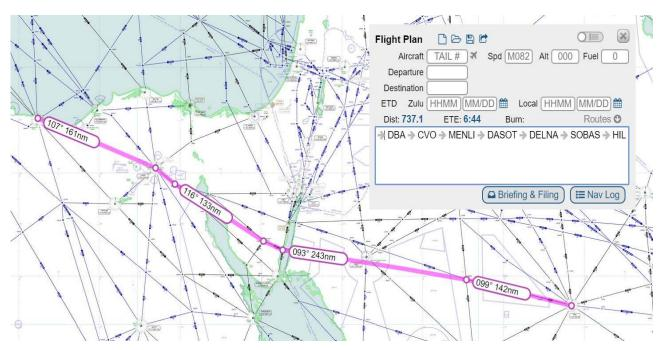
II. Structure

- 6. The Catalogue is divided into 2 elements:
 - 1. Current proposals for implementation
 - 2. Proposals on hold due to regional limitations on implementation

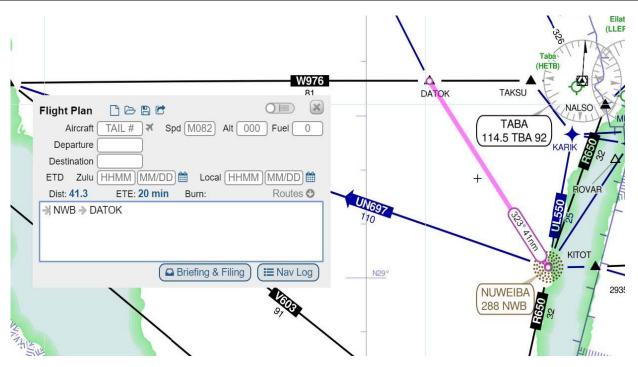
III. Processes

- 7. ICAO MID Office will send proposals included in the Catalogue to concerned States for their input:
 - If a proposal is accepted by all concerned States, it shall be moved to the MID ANP for implementation through the processing of Proposal for Amendment.
 - If any State has any comment on the proposal, a conference call or meeting (depending on the comments received) will be held with the concerned States and airspace users to reach a consensus on the proposal:
 - If a compromise is reached, the amended proposal will be moved to the ANP for implementation.
 - If a compromise was not possible, the proposal is returned to its originator for further study and removed from the Route Catalogue. The originator would then be able to review the proposal and submit a new one taking into consideration the limitations restricting the proposal from being implemented.

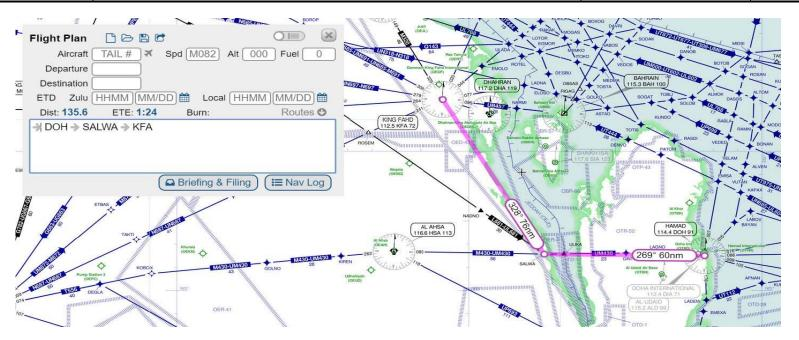
MID/RC-1	ATS Route Name: New Route	Inter-Regional Cross Reference if any	N/A	Users Priority	High	Originator/Date	RDWG/1	Last updated	New Proposal
Route Description		States Concerned	Implementation Status MID ANP Status		O ANP Status	Action Taken / Required		Expected time frame for each Action	
DBA-CVO-ME	NLI-DASOT-DELNA-SOBAS	Egypt	Not Implemented					with Egypt and Saudi	- Quarter 4-2017
Flight Level Ba	Flight Level Band: Eastbound		_				Arabia		
Potential traffic beyond	Potential traffic flow: North Africa and South Europe t beyond				No	ot in the Plan			
Justification	Justification								
Benefits									
Remarks									



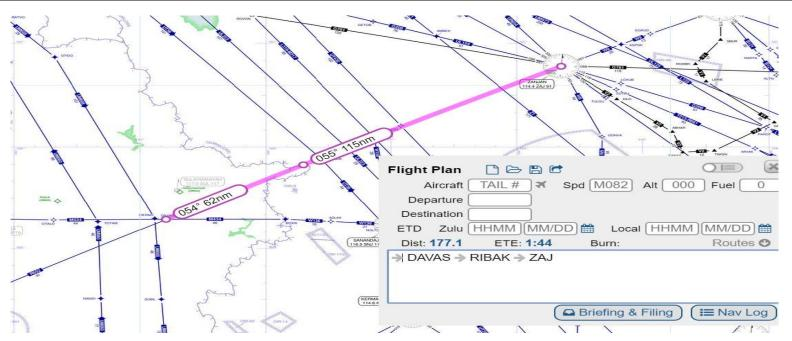
MID/RC-2	ATS Route Name: New Route	Inter-Regional Cross Reference if any	N/A	Users Priority	High	Originator/Date	RDWG/1	Last updated	New Proposal
Route Description		States Concerned	Implementatio	ntion Status MID ANP Status		Action Taken / Required		Expected time frame for each Action	
NWB-DATOK	NWB-DATOK		Not Implemented		Not in the Plan		To be addressed with Egypt		- Quarter 4-2017
Flight Level Ba	Flight Level Band: Westbound								
Potential traffic	Potential traffic flow: Asia and Middle East traffic to I				140	t in the Tran			
Justification	Justification								
Benefits					-				
Remarks									



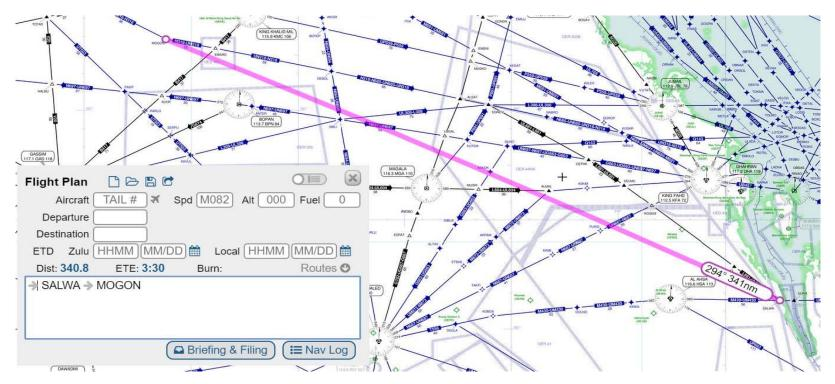
MID/RC-3	ATS Route Name: New Route	Inter-Regional Cross Reference if any	N/A	Users Priority	High	Originator/Date	RDWG/1	Last updated	New Proposal
Route Description		States Concerned	Implementation Status MID ANP Status		Action Taken / Required		Expected time frame for each Action		
DOH-SALWA (M430)-KFA Flight Level Band: Westbound Potential traffic flow: Doha Departures to North Af		Bahrain Qatar Saudi Arabia frica and West Europe	Not Implemented		Not in the Plan		To be addressed with Bahrain, Qatar and Saudi Arabia		- Quarter 4-2017
Justification	Justification								
Benefits									
Remarks ON HOLD									



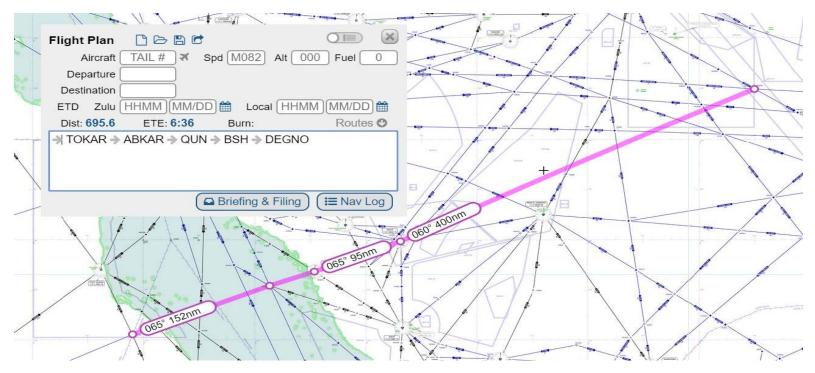
MID/RC-4	ATS Route Name: New Route	Inter-Regional Cross Reference if any	N/A	Users Priority	High	Originator/Date	RDWG/1	Last updated	New Proposal
]	Route Description		Implementation Status		MID ANP Status		Action Taken / Required		Expected time frame for each Action
DAVAS-RIBAK-ZANJAN (ZAJ) extension to R652		Iran	Not Implemented			To be addressed	with Iran and Iraq	- Quarter 4-2017	
Flight Level Ba	Flight Level Band: Westbound				No	ot in the Plan			
Potential traffi Baghdad FIRs	Potential traffic flow: traffic to/from Tehran FIR through Amman a Baghdad FIRs								
Justification									
Benefits									
Remarks									



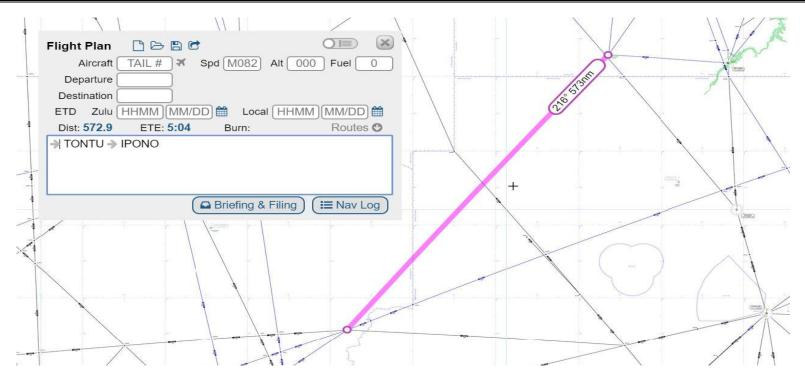
MID/RC-5	ATS Route Name: New Route	Inter-Regional Cross Reference if any	N/A	Users Priority	High	Originator/Date	RDWG/1	Last updated	New Proposal
]	Route Description Stat		Implementation Status		MID ANP Status		Action Taken / Required		Expected time frame for each Action
SALWA-MOGO			Not Implemented					with Bahrain, Qatar	- Quarter 4-2017
Flight Level Ba	Flight Level Band: Westbound Qatar Saudi Arabia		·		Not in the Plan		and Saudi Arabi	a	
Potential traffic	e flow:								
Justification									
Benefits									
Remarks	ON HOLD								



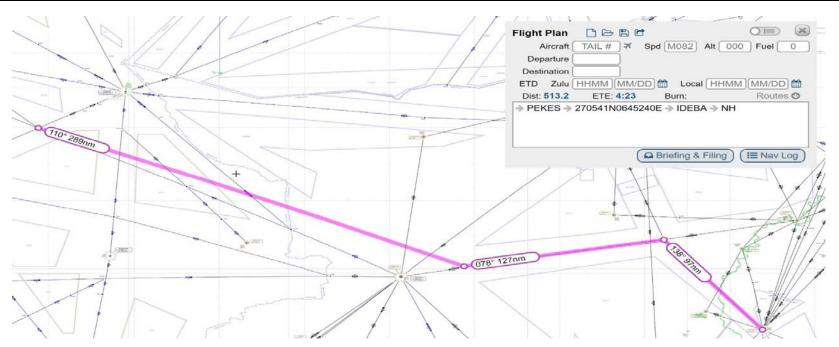
MID/RC-6	ATS Route Name: New Route	Inter-Regional Cross Reference if any	N/A	Users Priority	High Originator/Date		RDWG/1	Last updated	New Proposal
]	Route Description		Implementation Status		MID ANP Status		Action Taken / Required		Expected time frame for each Action
TOKAR-ABKA	TOKAR-ABKAR-QUN-BSH-DEGNO Eretria							ed with Eretria and	- Quarter 4-2017
Flight Level Ba	Flight Level Band: Bidirectional Saudi Arabia			Not in the Plan			Saudi Arabia		
Potential traffic	Potential traffic flow:								
Justification									
Benefits									
Remarks			-	-	-				



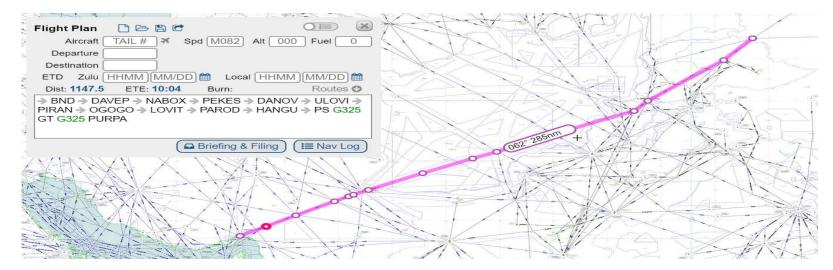
MID/RC-7	ATS Route Name: New Route	Inter-Regional Cross Reference if any	N/A	Users Priority	High	Originator/Date	RDWG/1	Last updated	New Proposal
Route Description		States Concerned	Implementation Status		MID ANP Status		Action Taken / Required		Expected time frame for each Action
TONTU-IPONO)	Egypt	Not Implemented					ed with Egypt and	- Quarter 4-2017
		Sudan	Not			Not in the Plan		Sudan	
Potential traffic west/south Afric	c flow : from Egypt, Jordan and Lebe	anon, etc. to Chad and							
Justification									
Benefits									
Remarks									



MID/RC-8	ATS Route Name: New Route	Inter-Regional Cross Reference if any	APAC Users Priority High Originator/Date		RDWG/1	Last updated	New Proposal		
	Route Description	States Concerned	Implementation Status		MID ANP Status		Action Taken / Required		Expected time frame for each Action
PEKES-NH	PEKES-NH Iran Plight Level Band: Bidirectional Pakistan		Not Implemented					sed with Iran and	- Quarter 4-2017
Flight Level Ba	Flight Level Band: Bidirectional		<u>]</u>		Not in the Plan		Pakistan To be addressed	ta the AIRARD TF/2	
Potential traffic	Potential traffic flow: Europe to East through Tehran FIR.								
Justification	Agreed upon during	g the Afghanistan Contin	gency Coordination	meeting					
Benefits									
Remarks									



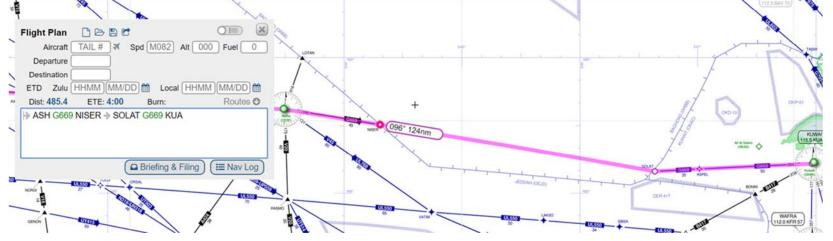
MID/RC-9a	ATS Route Name: New Route	Inter-Regional Cross Reference if any	APAC	APAC Users Priority High Originator/Date R		RDWG/1	Last updated	New Proposal	
]	Route Description	States Concerned	Implementation Status		MID ANP Status		Action Taken / Required		Expected time frame for each Action
	HANGU-G325-PURPA nd: FLAS TBD	Afghanistan	Not Implemented	Not Implemented		Not in the Plan		with Afghanistan. d to AIRARD TF/2	- Quarter 4-2017
Potential traffic	e flow: Gulf Traffic from/to Fareast						meeting		
Justification									
Benefits									
Remarks	9a and 9b are high	as preference							



MID/RC-9b	ATS Route Name: New Route	Inter-Regional Cross Reference if any	APAC	Users Priority	High	Originator/Date	RDWG/1	Last updated	New Proposal
]	Route Description		Implementatio	on Status	MID ANP Status		Action Tak	xen / Required	Expected time frame for each Action
	A453-PAROD-DUDEG-PATOX-OKB-IMGES- SABAR then G206 to PURPA		Not Implemented		Not in the Plan				- Quarter 4-2017

	D-14
Flight Level Band: FLAS TBD	
Potential traffic flow: Gulf Traffic from/to Fareast	
Justification	To be addressed with Afghanistan. To be addressed to the AIRARD TF/2
Benefits	meeting
Remarks	
Flight Plan 🗋 🗁 🖺 🕝	
Aircraft TAIL# Spd M082 Alt	000 Fuel 0
Departure	063° 205nm
Destination	0632
ETD Zulu HHMM MM/DD 🛗 Local HH	IMM MM/DD ∰
Dist: 1146.6 ETE: 10:11 Burn:	Routes ⊙
BND DAVEP NABOX PEKES DA	NOV - ULOVI -
PIRAN → OGOGO → LOVIT → PAROD → DU OKB → IMGES → SABAR → PURPA	DEG PAIOX P
	g) (i≣ Nav Log)
WEEKIN WILL VINNER	

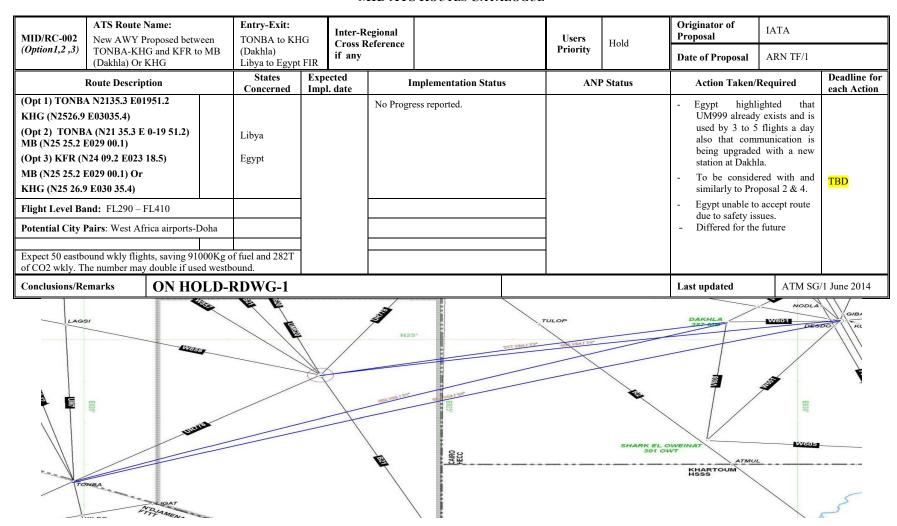
				B-15				
MID/RC-11	ATS Route Name: G669 New Route	Cross Reference		Users Priority	MID	Originator/Date	Last updated	New Proposal
	Route Description States Concerned 69 between NISER and SOLAT Saudi Arabia			on Status	MI	D ANP Status	Action Taken / Required	Expected time frame for each Action
	tht Level Band: FLAS TBD Saturi Arabia Iraq and Kuwait						To be addressed with Saudi, Iraq and Kuwait	- Quarter 2-2018
Levant to/from	evant to/from Iran/Far East				N	ot in the Plan		
Justification	Re-instate G669	as it used to be active for o	certain flows in certai	n periods of the	e year			
Benefits		les and air miles due to avo	oidance of seasonal je	t-stream				
Remarks								
Dep		Alt 000 Fuel 0	LOTAN		zar-			2.3 GAV 70)



MID/RC-xx	ATS Route Nam New Route	e:	Inter-Regional Cross Reference if any	APAC	Users Priority	High Originator/Date		RDWG/1	Last updated	New Proposal
]	Route Description		States Concerned	Implementation Status		MID ANP Status		Action Taken / Required		Expected time frame for each Action
Flight Level Band: FLAS TBD				Not Implemented		No	ot in the Plan	To be addressed	with	- Quarter 4-2017
Potential traffic	e flow: Gulf Traffic	from/to Fareast								
Justification										
Benefits										
Remarks										

ATS Route proposals on hold

MID ATS ROUTES CATALOGUE



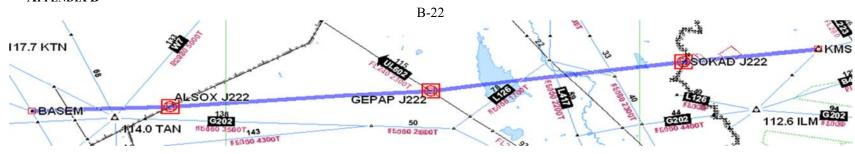
MID/RC-081	ATS Route Name: New Route UQ596		Entry-Exit: DAYFA – DAYFA – IMRAD then	Cross	-Regional s Reference		Users Priority	High	Originator of Proposal	IATA iFLEX	Proposal
	New Route 0Q390		A145 Eastboun Only	if an	y		111011113		Date of Proposal	17 May 2011	
1	Route Description		States Concerned	Expected Impl. date	I	mplementation Status	ANI	P Status	Action Taken/	Required	Deadline for each Action
SEB				-	No progr	ess reported			Needs to be discuss	•	
HORUJ			Libya						Needs to be discussed		
DAYFA			E						Needs to be discuss Jeddah FIR if A145		TBD
DANAD			Egypt						bidirectional East of		
IMRAD			Saudi Arabia						Implement if possib	le	
ALMAL							Not in	the ANP	Priority Routes		
Flight Level Band: Potential City Pairs: Dakar FIR, Algiers FI											
	Pairs: Dakar FIR, ro FIR, Jeddah FIR	Algiers FIR,									
Conclusions/Re	DAYFA COO UM999	HOLD-I		UKAM	083M: 1	R	WE WE	The Voice		11 14.2 \$	OTE TO
		8	B					UM999 A	A145	115.5	3.9 ŴĘJ

ID/RC-083	ATS Route Name:		Entry-Exit:		Regional Reference	TOP TEN	Users	High	Originator of Proposal	IATA iFLEX	K Proposal	
22/110 000	New Route UQ598	Westbound	DITAR – AST	if any		TOT ILL.	Priority	111611	Date of Proposal	Date of Proposal 17 May 2011		
	Route Description		States Concerned	Expected Impl. date	I	mplementation Status	ANP	Status	Action Take	en/Required	Deadline for each Action	
AST DITAR 26 59 (03N 025 00 00E	Libya Egypt		•					Important Segmen		TBD	
Flight Level B		I							Egypt advised that possible currently.	DITAR-AST not		
Potential City	Pairs:								possible currently.			
Conclusions/R	emarks ON	HOLD-	RDWG-1						Last updated	ATM SG/1 June 2	014	
	TRIPOLI HULL GG203 CAIRO HECC		E026"	E027*	3)	E029°	(1881)	E030"	AST	1/608	A	
I	DITAR		West-fi	Megg		West	ALTAT	DSI)	EGNAM E	A STREET	/ k	

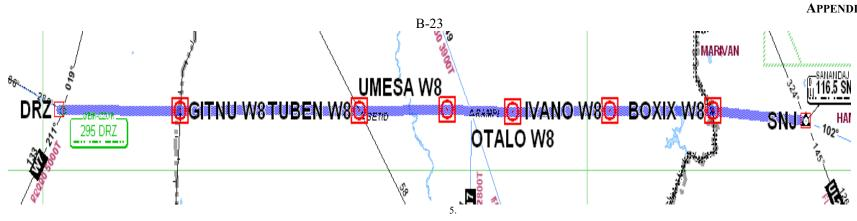
MID/RC-027	ATS Route Name: M320	Entry-Exit:		Regional Reference		Users	URGENT	Originator of Proposal	Iraq				
WIID/IC-027	ATO Route Name. M320	KUA-RAPLU	if any			Priority	CRGLIVI	Date of Proposal	RDGE/11 (Od	et 2009)			
1	Route Description	States Concerned	Expected Impl. date	I	mplementation Status	ANI	Status		on Taken / Required exported by Kuwait at				
KUA MOBIS 295109 RUGIR 303219 NADOX 31050 ELODI 320256 LOPAM 32375 SUTRI 3307011 RAPLU 332300	N 0460618E 5N 0451851E N 0435126E 7N 0425806E N 0421128E NN 0414530E	Kuwait Iraq		from 2. Poin new. 3. Coor	ting RNAV designator M320 Kuwait proposed). ts highlighted in yellow are dination with Kuwait required ontinuation of route within their ace.		ATS.1 Table wait FIR	Not supported by present. Needs further studio differed for the futu KUA – RAPLU need implemented	March 2010				
Flight Level Ba Potential City I	and: FL200-FL410												
Conclusions/Re		-RDWG-1		1		l		Last updated ATM SG		/1 June 2014			
_	SUTRI M32		and the second	1	G202		112.6 IL	M 116.4 I	(RD				
	113.3 AAR		7116.		The same of the sa	ох мз20 © ¢।	JGIR M32	0	200025 1140 AW				

MID/RC-028	ATS Route Name: J22	22	Entry-Exit:	Cuosa	Regional Reference			Users	URGENT	Originator of Proposal	Iraq	
WIID/KC-028	A 15 Route Name: 32		BASEM-KMS	if any				Priority	UKGENI	Date of Proposal	RDGE/11 (C	ect 2009)
	Route Description		States Concerned	Expected Impl, date	I	mplementation Status	s	ANP	Status	Action Taken	Required	Deadline for each Action
BASEM 33331 ALSOX 33370 GEPAP 334906 SOKAD 34105 KMS KERMA Flight Level Ba Potential City I	ON 0392000N 5N 0422851E 1N 0453226E NSHAH and: FL200-FL410		Iraq Iran		2. Cooreq req rou 3. Nev	nts highlighted in ye v. ordination with Syria uired for the continu te within their airspace w route in the Baghdad ess reported	and Iran nation of	Table. Im S Change	ble in ATS.1 plemented in yria e of Route or Required	Syria - ATS rout in close with AT UR785 would traffic co - Iraq was reconsid the AT with G2 change t designat	e J222 is proximity as route that cause offlict asked to the route 202 and the route or.	TBD
Conclusions/Re	emarks ON I	HOLD-	RDWG-1	I	ı					Last updated		/1 June 2014

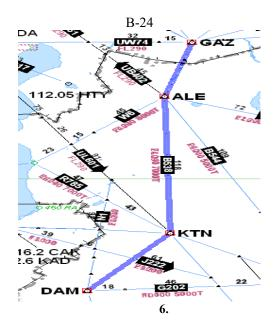




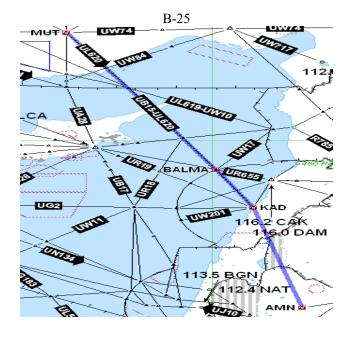
MID/RC-029	ATS Route Name: W8	Entry-Exit:		egional Reference		Users	URGENT	Originator of Proposal Iraq		1	
WIID/RC-02)	A15 Route Name. Wo	GITNU-HAB	if any	ciciciicc		Priority	OKGLIVI	Date of Proposal	RDGE/11 (O	ct 2009)	
	Route Description	States Concerned	Expected Impl. date	I	mplementation Status	ANI	Status	Action Taken /	Action Taken / Required Deadle each A		
TUBEN 3517 UMESA 3517 OTALO 3517 DAVAS 3517	724N 0411553E 724N 0425434E 741N 0434307E 700N 0441900E 724N 0451235E 724N 0460921E	Syria Iraq Iran		RNA P rec 2. Point 3. Coor requi withi	ge route designator to regional V route designator (L, M, N or puested). s highlighted in yellow are new. dination with Syria and Iran red for the continuation of route n their airspace. route in the Baghdad (FIR)			Points highlighted in new. - Syria request time to e proposal establishment route.	ed additional xamine the for the	TBD	
Flight Level Ba	nd: FL200-FL410			No progr	ess reported						
Potential City I	tential City Pairs:										
Conclusions/Re	emarks ON HOL	D-RDWG-1						Last updated	ATM SG	/1 June 2014	



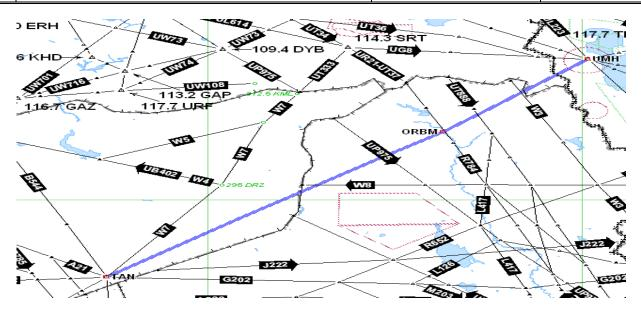
MID/RC-062	ATS Route Name:				er-Regional	Reference		Users	High	Originator of Proposal	IATA	
(ex B538)	New Route		DAMASCUS	-	any			Priority	mgn	Date of Proposal	MIDANPIRO	G/10
	Route Description	ı	States Concerned	Expected Implementation date	n- I	mplementation Status		ANP	Status	Action Taken/	Required	Deadline for each Action
(GAZIANTEP) ALEPPO KARIATAIN DAMASCUS			Syria		(B544)		shed as			No updates		
Flight Level Ba	nd:				No progr	ess reported						
Potential City 1	Potential City Pairs:											
Conclusions/Re		gment GAZIAN' N HOLD-	ГЕР-ALEPPO im RDWG-1	plemented ((B544)		-	-		Last updated	ATM SG	/1 June 2014



MID/RC-063	ATS Route Name:	S Route Name:				Inter-Regional Cross Reference		Users	High	Originator of Proposal	IATA		
(ex B545)	New Route		BALMA-AMN	A A A T	if any	ici ciice			Priority	Tilgii	Date of Proposal	MIDANPIRO	G/10
	Route Description		States Concerned	Expec Impl.		In	nplementation Statu	s	ANI	Status	Action Taken/l	Required	Deadline for each Action
KHALDEH AMMAN			Jordan Lebanon Syria]		BALMA – Inted as (UB15/UL620) – AMMAN not implement				Not feasible current	у	
Flight Level Ba	and:				1	No progre	ss reported						
Potential City I	Pairs:												
Conclusions/Re	emarks ON	HOLD-I	RDWG-1	1	<u> </u>				1		Last updated	ATM SG	/1 June 2014

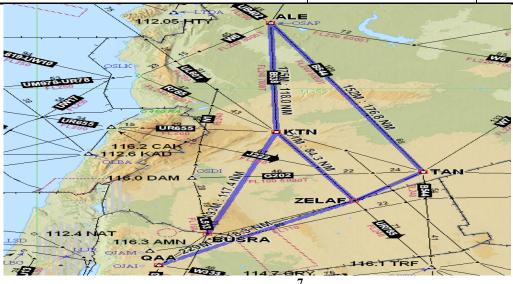


MID/RC-067	ATS Route Name:		Entry-Exit:	Inter-Regional Cross Reference					Users	High	Originator of Proposal	IATA	
(ex G671)			TANF-UMH		if any	riei ence			Priority	High		MIDANPIRO	G/10
]	Route Description	on	States Concerned	Expe Impl.	cted . date	I	mplementation Statu	s	ANF	Status	Action Taken/l	Required	Deadline for each Action
TANF MOSUL UMH			Syria Iraq Iran			No progre	ess reported				No update		
Flight Level Ba	nd:												
Potential City F	Pairs:												
					F								
Conclusions/Re	-RDWG-1	•							Last updated	ATM SG	/1 June 2014		

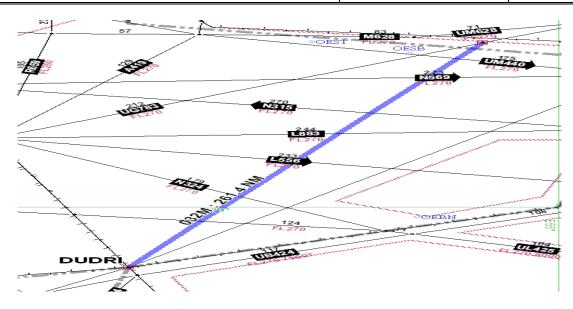


			Entry-Exit:		Inton D						Originator of Proposal	IATA	
MID/RC-077	ATS Route Name: New route		LOSUI Cr		Inter-Re Cross R if any	Cross Reference			Users Priority	High	Date of Proposal	ARN TF/2	
	Route Description		States Concerned	Expec Impl.		I	mplementation Statu	s	ANI	P Status	Action Taken/l	Required	Deadline for each Action
BINKO			Egypt								Egypt has no object		
RASNO			Lybia								establish the route a directional	s Uni-	
LOSUL			Malta										
Flight Level Ba	and: Upper Airspace					No progr	ess reported						
Potential City I	Pairs:												
Conclusions/Re	Conclusions/Remarks ON HOLD-RD										Last updated	ATM SG	/1 June 2014

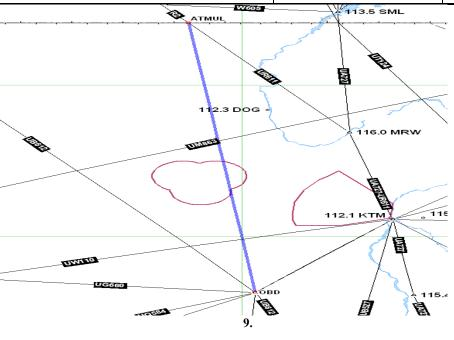
MID/RC-080	ATS Route	Name:		Entry-Exit:		Inter-Re				Users	High	Originator of Proposal	ICAO EUR/I	NAT
MID/RC-000	New Route		BUSRA - KTN		Cross Reference if any			Priority	High	Date of Proposal	17 May 2011			
Route Description		States Concerned	Expected Implementation date		I	mplementation Stat	18	ANI	? Status	Action Taken/Required		Deadline for each Action		
	BUSRA 322000N 0363700E KARIATAIN (KTN)			Syria			No progress reported					State letter to be sent to Syric input.		
Flight Level Ba	nd:									Not	in ANP	Awaiting final approval for implementation		
Potential City Pairs: HEGN - UUDD														
Conclusions/Re	onclusions/Remarks Shortens the distan ON HOLD-F			•							Last updated	ATM SO	6/1 June 2014	



MID/RC-096	ATS Route Na		Entry-Exit:		Inter-Regional Cross Reference			Users	High	Originator of Proposal	IATA iFLEX	Proposal
MID/RC-090	New Route UQ578; Bidirectional		DUDRI - TAN		if any			Priority	riigii	Date of Proposal	17 May 2011	
Route Description			States Concerned	Expect Impl. o		Implementation Status		ANP Status		Action Taken/Required		Deadline for each Action
DUDRI 190000	N 0520000E	Bahrain			No pro	ress reported				Level Restriction FL	300/320	
TANSU 224136	N 0542828E	UAE										TBD
Flight Level Ba	nd:											
Potential City I	Pairs:											
	·											
Conclusions/Re	onclusions/Remarks ON HOLD-RDWG-1									Last updated	ATM SG	/1 June 2014



MID/RC-099	ATS Route Name: New Route ATMUL-OBD		Entry-Exit:	Cro	er-Regional		Users	High	Originator of Proposal	IATA	
MID/RC-099			ATMUL-OBD	if a			Priority	mgn	Date of Proposal		
Route Description		States Concerned	Expected Implemen tation date	- I	mplementation Status	AN	P Status	Action Taken/Required		Deadline for each Action	
ATMUL OBD		Egypt Sudan			No progr	ess reported			ATS Route Segment ATMUL to OBD in Khartoum FIR		TBD
Flight Level Ba	nd:								Sudan has no object:	ion	
Potential City l	Pairs:	_									
Conclusions/Re	Conclusions/Remarks ON HOLD-RDWG			_					Last updated	ATM SG	/1 June 2014



APPENDIX C

MID Region AIDC/OLDI Applicability Area (Priority 1 and 2 for Implementation) As of July 2018

ACC			A	djacent ACCs			
Amman	Cairo (1)	Baghdad (2)	Damascus (2)	Jeddah (1)	Tel A	viv (2)	
Baghdad	Amman (2)	Ankara (1)	Damascus (2)	Jeddah (2)	Tehran (2)	Kuwait (1)	
Bahrain	Doha (1)	Emirates (1)	Jeddah (1)	Kuwait (1)	Riyadh (1)	Tehran (2) AFTN MSG	Dammam(2)
Beirut	Damas	scus (2)	Nicosia (1)				
Cairo	Amman (1)	Athena (2)	Jeddah (1)	Khartoum (1)	Nicosia (1)	Tel Aviv (2)	Tripoli (2)
Damascus	Amman (2)	Ankara (2)	Bagdad (2)	Beirut (2)	Nicosia (2)		
Doha*	Bahrain (1)	Emirates (1)	Jeddah (2)	Riyadh (2)			
Emirates	Bahrain (1)	Doha (1)	Jeddah (1)	Muscat (1)	Tehran (2) AFTN MSG		
Jeddah	Amman (1)	Asmara (2)	Baghdad (2)	Bahrain (1)	Cairo (1)	Doha (2)	Emirates (1)
Jeuuan	Khartoum (1)	Kuwait (2)	Muscat (1)	Riyadh (1)	Cano (1)	Sana'a (2)	Emilates (1)
Riyadh	Bahrain (1)	Doha (2)	Kuwait (2)	Jeddah (1)			
Khartoum	Addis (1)	Asmara (2)	Brazzaville (2)	Cairo (1)	Entebbe (2)	Jeddah (1)	Juba (1)
Knartoum	Kinshasa (2)	N'Djamena (2)	Nairobi (2)	Tripoli (2)			
Kuwait	Baghdad (1)	Bahrain (1)	Jeddah (2)	Tehran (2)			
Muscat	Emirates (1)	Jeddah (1)	Karachi (2)	Mumbai (1)	Sana'a (2)	Tehran (1)	
Sana'a	Djibouti (Addis Ababa) (2)	Asmara (2)	Jeddah (2)	Mogadishu (2)	Mumbai (2)	Muscat (2)	
Tehran	Ankara (1)	Ashgabat (2)	Baghdad (2)	Bahrain (1)	Baku (2)	Emirates (2) AFTN MSG	Kabul (2)
	Karachi (1)	Kuwait (2)	Muscat (1)	Yerevan (2)			
Tripoli	Algiers (2)	Cairo (2)	Khartoum (2)	Malta (2)	N'Djamena (2)	Niamey (2)	Tunis (2)

^{(1) =} Priority 1 for implementation based on the number of traffic movements and/or operational needs (Green color means already implemented)

⁽²⁾ = Priority 2 for implementation based on the number of traffic movements or if other solution is in place such as exchange of information via AFTN

APPENDIX D

MID Region SSR Codes Allocation

Code	AMMAN	BAGHDAD	BAHRAIN	BEIRUT	CAIRO	DAMASCUS	DOHA TMA	EMIRATES	JEDDAH	KHARTOUM	KUWAIT	MUSCAT	SANA'A	TEHRAN	TRIPOLI
0001-00772															
0101-01771										T					
0200-02771									D						
0300-03772															
0400-04772	D							D							
0500-05771								T							
0600-06771					D			D			D				
0700-07771	T														
1001-10771		T													
1101-1177 ¹	D							D						D	
1200-12771			D							D					
1300-13771		D						D							D
1400-14771											T				
1500-1577 ¹														D	
1600-1677 ¹					T										
1700-1777 ¹								T							
2001-20773															
2100-21771			D												
2200-22771			T												
2300-23771					D		D								
2400-24771	D														
2500-25771				D					D						
2600-26771			T												
2700-27771			D		D										
3000-30771						D			D						
3100-31771									T						
3200-32771			T												
3300-33771					T										
3400-34771								T							
3500-3577 ¹									D						
3600-36771														T	
3700-37771											D		D		
4000-40771												T			
4100-41771									D					D	
4200-42771									T						

Code	AMMAN	BAGHDAD	BAHRAIN	BEIRUT	CAIRO	DAMASCUS	DOHA TMA	EMIRATES	JEDDAH	KHARTOUM	KUWAIT	MUSCAT	SANA'A	TEHRAN	TRIPOLI
4300-43771				T											
4400-44771			T												
4500-4577 ¹									T						
4600-46771										D		D			
4700-47771												T			
5000-50771									D						
5100-51771														T	
5200-52771									T						
5300-53773															
5400-5477 ¹														T	
5500-5577 ³															
5600-5677 ¹									D					D	
5700-5777 ¹						T									
6000-60771								D		D					
6100-6177 ¹								D					D		
6200-62771								T							
6300-63771									D					D	
6400-6477 ³															
6500-6577 ¹												D			
6600-6677 ¹												D			
6700-6777 ²															
7001-7077 ¹													T		
7100-7177 ²															Т
7200-72771		T													
7300-73771					T										
7400-7477 ¹		D													
7501-75772															
7613-76772															
7701-7775 ²															

T: codes allocated for Transit use

D: codes allocated for Domestic use

.____

¹ Series allocated to the MID Region and Assigned to MID States

² MID Region SSR Reserve List for Domestic use

³ MID Region SSR Reserve List for Transit use



INTERNATIONAL CIVIL AVIATION ORGANIZATION

MIDDLE EAST AIR NAVIGATION PLANNING AND IMPLEMENTATION REGIONAL GROUP (MIDANPIRG)

MIDDLE EAST SECONDARY SURVEILLANCE RADAR CODE MANAGEMENT PLAN (SSR CMP)

Edition June December, 20158

THE DESIGNATIONS AND THE PRESENTATION OF MATERIAL IN THIS PUBLICATION DO NOT IMPLY THE EXPRESSION OF ANY OPINION WHATSOEVER ON THE PART OF ICAO CONCERNING THE LEGAL STATUS OF ANY COUNTRY, TERRITORY, CITY OR AREA OF ITS AUTHORITIES, OR CONCERNING THE DELIMITATION OF ITS FRONTIERS OR BOUNDARIES.

Page 4 June 2015

MIDDLE EAST SSR CODE MANAGEMENT PLAN

TABLE OF CONTENTS

1	SCOI	PE	1
	1.1	Relationship to MID Air Navigation Plan (Doc 9708)	1
2	DEFI	INITIONS AND ABBREVIATIONS	2
	2.1	Definitions	2
	2.2	Abbreviations	3
3	INTR	RODUCTION	4
	3.1	Objectives of the Middle East SSR Code Management Plan	4
	3.2	General Principles To Meet The Objectives	4
	3.3	Monitoring of the Plan	5
4	PERM	MANENT CODE DISTRIBUTION AND CATEGORIES	5
	4.1	Distribution of codes	5
	4.2	Special purpose codes	6
	4.3	Transit codes	7
	4.4	Domestic codes	7
5	ORC	AM	8
	5.1	OUTLINE OF ORCAM OBJECTIVES	8
6	ORC	AM SYSTEM REQUIREMENTS	9
	6.1	Introduction	9
	6.2	General System Considerations	9
	6.3	Essential Capabilities for Automated ATC Ground Systems	10
API	PENDI	IX A - PARTICIPATING AREAS	i
API	PENDI	IX B - GENERAL PROCEDURES FOR SSR CODE ASSIGNMENT	<u>iv</u> iii
API	PENDI	IX C - IMPLICATIONS FOR AUTOMATION	. <u>viii</u> vii
API	PENDI	IX D - DEVELOPMENT OF AUTOMATED SSR CODE ASSGNEMENT SYS	STEMS

Page 2 June 2015

1 SCOPE

1.1 RELATIONSHIP TO MID AIR NAVIGATION PLAN (DOC 9708)

- 1.1.1 The *Middle East Secondary Surveillance Radar Code Management Plan* has been produced on behalf of the Middle East Air Navigation Planning and Implementation Regional Group (MIDANPIRG).
- 1.1.2 The purpose of MID CMP is to detail the requirements to be met by the MID States of the ICAO Middle East (MID) Region in order to comply with the provisions of the Middle East Basic Air Navigation Plan (MID ANP) (ICAO Doc 9708, Volume I) and the Middle East Facilities and Services Implementation Document (MID FASID) (Doc 9708, Volume II) as they it pertains the management of Secondary Surveillance Radar (SSR) codes in the ICAO MID Region. This document incorporates text that currently comprises Attachment B to the MID FASID along with new material to document the management of the regional SSR Code pool.
- 1.1.3 The technical requirements and associated procedures may also be adopted by States in adjoining ICAO Regions which elect to participate in the Originating Region Code Assignment Methodology (ORCAM) for the management of SSR codes.
- 1.1.4 All references to SSR Codes are confined to Mode 3/A.

Page 1 June 2015

2 DEFINITIONS AND ABBREVIATIONS

2.1 **DEFINITIONS**

Assigned Secondary Surveillance Radar code (ASSR) The SSR code assigned by an ATS Unit (ATSU) to a departing aircraft or

to an aircraft entering the airspace of the ATSU.

Note: In cases where the Previous Secondary Surveillance Radar code

(PSSR) can be retained, PSSR and ASSR can be the same code

(SSR) Code The number assigned to a particular multiple pulse reply signal transmitted

by a transponder in Mode A or Mode C.

Code allocation The distribution of SSR Codes to a State, unit or service.

Code assignment The distribution of SSR codes to aircraft.

Code block A continuous series of four-digit codes from the same code series.

Code series A group of 64 four-digit codes having the same first two digits.

Direction of flight The direction shall be defined as a combination of one or more:

a) exit points or receiving Areas of Responsibility (AOR); and

b) destinations (defined by the first, the first two, the first three or all

four letters of an ICAO location indicator).

Directional assignment

Assignment of an SSR code based on the direction of the flight.

Discrete code A four-digit code with the last two digits not being "00".

Domestic code A code allocated to a specific AOR for use by designated ATC unit(s)

within that AOR or, subject to certain conditions, across AOR boundaries.

Expectation window A window of variable size around a 4D position, defined by flight plan

information, at which a flight is expected to enter the AOR.

An SSR identity code containing combinations of A, B, C and D pulses (any reply generated by a 4096-code transponder where the digits fall in

the range 0-7).

Geographical correlation

Four-digit code

Correlation of a flight with its flight plan using the geographical position of the flight by means of "Expectation Windows" in cases where the SSR code is already in use by one or more other flights within the same AOR.

Mode S Conspicuity Code

In order to maximise SSR code savings through Mode S Elementary Surveillance (ELS), all aircraft identified via the down linked Aircraft Identification (ACID) use the same SSR code, the Mode S Conspicuity

Code A1000.

Octal block A block of 8 four-digit codes from the Same Series and having the first

three digits common. They may be identified by indicating their third digit when referring to the Code Series e.g. Codes 0010-0017 may be

referred to as Codes 00(1).

Participating area (PA)

An area of specified dimensions comprising the areas of ATS unit responsibility of one or more States.

Previous Secondary Surveillance Radar code (PSSR) The SSR code transmitted by an aircraft when entering the airspace of an ATSU or when being transferred by the transferring unit.

Note: In cases where the PSSR can be retained, PSSR and ASSR can be

the same code.

Page 2 June 2015

Simultaneous code Assignment of an SSR code, which is already in use within the same

AOR, to an aircraft in accordance with procedures which ensure that the two aircraft will be exiting the AOR in opposite or nearly opposite

directions.

Retention of an SSR

code

use

Accepting an aircraft from the transferring unit without changing the SSR code. A code can be retained if no other aircraft within the AOR uses the same code and if the retention of the code is in accordance with the Code

Allocation List (CAL).

Transit code A code allocated to a State for a specified ACC for assignment to an

aircraft engaged in transit flights within the originating PA or, subject to

certain conditions, to specified locations in succeeding PAs.

2.2 ABBREVIATIONS

ABI Advance Boundary Information

ACID Aircraft Identification

ADEP Aerodrome of Departure

ADES Aerodrome of Destination

AOR Area of Responsibility

ASSR Assigned Secondary Surveillance Radar code

ATC Air Traffic Control

ATS Air Traffic Services

ATSU Air Traffic Services Unit

CAL Code Allocation List for the Middle East Region

CMP Code Management Plan

COD SSR Code Assignment Message

MIDANPIRG Middle East Air Navigation Planning and Implementation Regional Group

ELS Elementary Surveillance

FDPS Flight Data Processing System
FIR Flight Information Region

NM Nautical Mile

ORCAM Originating Region Code Assignment Method

PA Participating Area

PSSR Previous Secondary Surveillance Radar code

RDPS Radar Data Processing System
SSR Secondary Surveillance Radar
VSP Variable System Parameter

Page 3 June 2015

3 INTRODUCTION

3.1 OBJECTIVES OF THE MIDDLE EAST SSR CODE MANAGEMENT PLAN

- 3.1.1 The Middle East SSR Code Management Plan (MID SSR CMP) has been established to provide States in the ICAO MID Region with means to coordinate the use of SSR codes based on the principles of the Originating Region Code Assignment Method (ORCAM), which provides for the most efficient and economical use of codes.
- 3.1.2 The MID SSR CMP will foster the implementation of ORCAM which will ultimately allow for an assigned discrete code which would, whenever possible, be retained throughout the flight.
- 3.1.3 For the development of automated SSR code assignment systems, reference should be made to Paragraph 66 below.
- 3.1.4 On the basis of the above, a detailed Code Allocation List (CAL) for the MID Region Participating Area (PA) and certain adjacent areas was developed. The CAL is maintained by the ICAO MID Regional Office as a Supplement to MID Doc 9708.
- 3.1.5 The agreed allocation of SSR codes to States and ATS units are documented in Part A of the CAL. The detailed listing of codes serving both transit and domestic purposes is shown in Part B of the CAL. The CAL is at Attachment Bincluded in to the MID FASIDEANP, Part IV.

3.2 GENERAL PRINCIPLES TO MEET THE OBJECTIVES

- 3.2.1 The detailed principles governing the use of SSR codes in the MID Region are based on the following general principles which are provided by or are complementary to the worldwide provisions detailed in *Procedures for Air Navigation Services Air Traffic Management* (PANS-ATM, Doc 4444), Chapter 8:
 - a) codes shall be allocated to States in accordance with regional air navigation agreements, taking into account overlapping radar coverage over adjacent airspace;
 - b) codes are allocated to Air Traffic Services Units (ATSU) on the basis of duly justified operational requirements; their number is primarily established by taking into account the number of aircraft to be handled simultaneously and the system capabilities;
 - the appropriate ATS authority shall establish a plan and procedures for the allocation of codes to ATSUs;
 - d) the plan and procedures for the allocation of codes to ATSUs shall be compatible with those practised in adjacent States;
 - e) codes shall be assigned to aircraft in accordance with the plan and procedures laid down by the appropriate ATS authority;
 - f) whenever there is a need for individual aircraft identification, each aircraft shall be assigned a discrete code which should, whenever possible, be retained throughout the flight;
 - g) the assignment of a code should preclude the use of this code for any other function within the area of coverage of the same SSR for a prescribed time period; and
 - h) to reduce pilot/controller workload and the need for communications, the number of code changes required shall be kept to the minimum.
- 3.2.2 SSR codes should be used for ATS purposes only.

- 3.2.3 Code allocations are expressed in terms of complete code series or specified parts thereof. In special cases, such requirements may even cover designated discrete codes.
- 3.2.4 Codes intended to be used for transit purposes are allocated to States for use by specified ATSUs within the MID PA. Where provided for in the *Middle East SSR Code Management Plan* and under clearly defined circumstances, such codes may also be designated for use across PA boundaries.
- 3.2.5 Codes intended to be used for domestic purposes are allocated to States for use by specified ATSUs requiring limited geographical protection for such codes. Where provided for in the MID SSR CMP and under clearly defined circumstances, such codes may also be designated for use across national boundaries.

3.3 MONITORING OF THE PLAN

- 3.3.1 Provisions regarding the progressive implementation and monitoring of the MID SSR CMP have been agreed by MIDANPIRG. In this connection, the management of the MID SSR CMP is exercised by the ICAO MID Regional Office. States expecting to introduce or change SSR facilities are requested to advise the ICAO MID Regional Office at least six months in advance, in order to provide sufficient time to carry out any necessary coordination.
- 3.3.2 To be effective, the MID SSR CMP must be kept up to date. While its contents will be reviewed regularly, it is the responsibility of all States to inform the ICAO MID Regional Office promptly of any variations proposed or considered necessary with respect to their code allocations, relevant to ATS infrastructure developments and/or the guidance material provided in the MID SSR CMP.
- 3.3.3 In order to serve their purposes it is imperative that the MID SSR CMP and the CAL are kept up to date. States are therefore required to inform the MID Office of ICAO promptly of any requests for changes, additions or deletions in regard to the use of specific codes, as follows:

ICAO MID Regional Office

Subject: SSR Code Management

E-mail:

icaomid@icao.int Fax: +2 (02) 22674843

4 PERMANENT CODE DISTRIBUTION AND CATEGORIES

4.1 DISTRIBUTION OF CODES

- 4.1.1 Certain codes are reserved for special purposes on a worldwide scale or have been put in a common pool for use in the MID Region. The remaining code series for use in the ICAO MID Region are divided into two distinct types: transit codes and domestic codes. Both domestic and transit codes may be used as directionally assigned codes beyond their normal application under clearly defined and published circumstances, and appropriately coordinated through ORCAM.
- 4.1.2 The number of codes used for transit purposes has to take account of the extended geographical protection required, in order to reduce to a minimum the chances of confusion between the identities of two different aircraft assigned with the same discrete code. The MIDANPIRG has agreed that the retention time should normally be two hours.

Page 5 June 2015

- 4.1.3 The number of codes used for domestic purposes can be kept relatively small as they may be repeated within the same State or they can be used by other States provided a buffer is established. In some cases, by agreement, they can be used across national boundaries.
- 4.1.4 Furthermore, the allocation possibilities can be increased significantly by dividing specific code series into smaller contiguous codes. When this method is used for transit flights bilateral agreement may be required.

4.2 SPECIAL PURPOSE CODES

4.2.1 Specific codes in certain series are reserved for special purposes as follows:

Series 00	Code 0000 is available as a general purpose code for domestic use by any of the following States:
	Bahrain, Egypt, Iran, Iraq, Jordan, Kuwait, Lebanon, Oman, Qatar, Saudi Arabia, Syria, United Arab Emirates, Yemen.
Series 10	Code 1000 reserved for use as a conspicuity code for Mode S
Series 20	Code 2000 shall be used by flight crews in the absence of any Air Traffic Control (ATC) instructions or regional agreements unless the conditions for the use of codes: 7000,7500, 7600 and 7700 apply.
Series 70	Code 7000 shall be used by flight crews not receiving ATS service in order to improve detection of suitably equipped aircraft in areas specified by States, unless otherwise instructed by ATS.
Series 75	Code 7500 is reserved for use in the event of unlawful interference.
Series 76	Code 7600 is reserved for use in the event of radio communications failure.
Series 77	Code 7700 is reserved for use in the event of emergencies and interception*. Code 7776 and Code 7777 are reserved for SSR ground transponder monitoring.
Codes 7601-7612	Are reserved for humanitarian flights.
Common SSR Code Pool	The following code blocks have been reserved for tactical allocation to States on a temporary basis to support large scale activities:

4.2.2 Discrete codes in the series 00 are allocated to States for use for domestic purposes. States in the MID Region are generally allocated two octal blocks of four-digit codes per State in such a manner that code duplication is avoided at FIR boundaries. The allocation of octal blocks is shown in the CAL.

Page 6 June 2015

^{*}Note.— The word "interception" in this context does not include intercept and escort service provided, on request, to an aircraft in distress, in accordance with Volumes II and III of the International Aeronautical and Maritime Search and Rescue Manual (Doc 9731).

4.3 TRANSIT CODES

- 4.3.1 Transit codes are allocated for assignment to transit flights. Aircraft will retain the assigned code within the geographical limits of the MID PA or, in the case of an agreement between States concerned, across the PA boundary.
- 4.3.2 The allocation of transit codes in the MID Region is based on one PA¹ which has been determined on the basis of the flow of air traffic in the region. It is shown on the Chart at **Appendix A** and includes the following States:
 - **PA MID** Bahrain, Egypt, Iran, Iraq, Jordan, Kuwait, Lebanon, Libya, Oman, Qatar, Saudi Arabia, Sudan, Syria, United Arab Emirates and Yemen.
- 4.3.3 Transit codes shall be assigned in accordance with the following principles:
 - a) when an aircraft enters the MID PA (either on departure or in flight), it will be assigned a discrete code by the first ATSU concerned at a Variable System Parameter (VSP) of not less than 30 minutes prior to activation of the flight entering the MID PA or when departing, upon ATC clearance delivery or at start up, whichever is later;
 - b) each aircraft will keep the original code assigned on entering the MID PA for the entire flight within the PA. Appropriate code protection criteria have to be applied in order to avoid duplication by too early reassignment of the same code. Efforts should be made to reduce the "protection period" while retaining adequate protection. It has been agreed that the normal retention value shall be two hours; and
 - c) a code change will be required at the time an aircraft crosses the MID PA boundary, unless special provision has been made for retention beyond the PA boundary.
- 4.3.4 In establishing the number and series of transit codes for both omni-directional and directional application, account is taken of the following factors:
 - a) the air traffic flows and main sources of transit traffic in the MID Region and likely trends;
 - b) the requirement for code series for a given ATC Unit. This requirement is derived from the total number of aircraft requiring assignment of a specific code during the busiest period of activity of that ATC Unit, taking into account a "protection period" after which any specific code assigned to an aircraft by an ATC Unit is normally available for reuse; and
 - c) the assignment of a specific code to an aircraft is ideally made, as late as possible before take-off, normally on start up or upon ATC clearance delivery, whichever is later or, when an aircraft in flight is imminently due to come under control, normally a VSP value of not less than 30 minutes.
- 4.3.5 The distribution of the available code series for transit purposes is shown in the CAL.
- 4.3.6 Specific arrangements are required to ensure that no conflicting situations will arise in border areas.

4.4 **DOMESTIC CODES**

4.4.1 Domestic codes are allocated for use by aircraft remaining within the boundaries of the agreed Area Of Responsibility (AOR) (normally within one State) or, in the case of agreement between States concerned, across agreed AORs. Domestic codes can also be used

Page 7 June 2015

.

The actual number of PAs to be established will depend on the results of the Secretariat study.

- for transit aircraft entering the MID PA and landing at an aerodrome within the AOR of the ATSU that has assigned the SSR code. The relevant code series for domestic purposes are shown in the CAL.
- 4.4.2 Domestic codes should be used so that utmost economy in the number of codes required is achieved. Domestic codes used for terminal purposes or within specified portions of the airspace (sectors) or across national boundaries will be assured protection in these functions from other uses of the same code through suitable systematic or procedural methods.
- 4.4.3 More detailed information concerning the procedures to be used for SSR code assignment can be found in **Appendix B**.

5 ORCAM

5.1 OUTLINE OF ORCAM OBJECTIVES

- 5.1.1 The objectives of ORCAM are:
 - a) to ensure safety by uniqueness and continuity;
 - b) enhance safety;
 - c) reduce workload;
 - d) improve system capacity; and
 - e) increase efficiency.
- 5.1.2 Uniqueness and continuity criteria are intended to provide permanent perceptibility and identification of aircraft with a minimum of errors and interruptions.
- 5.1.3 *Uniqueness*. Depending on system functionality, only one aircraft should respond using a given code in any particular area and at any given time. This provides an unambiguous code/callsign correlation and consequently an easy identification of aircraft.
- 5.1.4 *Continuity*. A code assigned to an aircraft should, whenever possible, be retained throughout the flight. This secures permanent display of aircraft identification.
- 5.1.5 The uniqueness and continuity criteria of ORCAM enhance safety by limiting the likelihood of identification errors. They also assist traffic flows since radar identification and all aspects connected with transfers are facilitated. This results in a reduction of workload (radiotelephony, identification monitoring, etc.) and substantially improves the overall system capacity.
- 5.1.6 In some areas the number of flights could exceed the number of SSR codes available. Some rationalization according to the nature of the flight (short-, medium- or long-haul, domestic, international or transit) and of the capabilities of the system is necessary for the most intensive possible use of codes.
- 5.1.7 Permanent code assignments and allocations based on the aircraft callsign, control position or any other systematic distinguishing features cannot be accepted because of the wasteful effects on the efficiency in use of codes required.

Page 8 June 2015

6 ORCAM SYSTEM REQUIREMENTS

6.1 Introduction

- 6.1.1 Middle East States are relying on the extensive use of SSR in automated ATC ground systems to ensure uninterrupted aircraft identification and maintenance of radar/flight plan correlation.
- 6.1.2 They have recognized the common availability of specified capabilities in automated ATC ground systems as being essential for:
 - a) participation of individual automated ATC units in a cooperative environment;
 - b) application of a common SSR Code assignment method in accordance with the ICAO principles;
 - c) efficient utilization of codes in automated ATC ground systems.
- 6.1.3 This "Statement of essential common capabilities for automated ATC ground systems in relation to the use of SSR" shown in paragraph 6.36.3 below, lists the capabilities concerned. It should be used by States as the basis to determine the minimum operational specifications for automated ground systems.

6.2 GENERAL SYSTEM CONSIDERATIONS

- 6.2.1 The application of automatic data processing in ATC ground systems allows for great freedom in the definition of system capabilities. This freedom should be exploited to:
 - a) provide for all essential capabilities related to the use of SSR in the <u>most simplest manner having due regard to operational requirements</u>; and
 - b) enable individual automated ATC ground systems to function as part of an inter-operable environment and to comply with agreed conventions facilitating such cooperation (e.g. principles and basic rules for code assignment, code assignment methods etc.).
- 6.2.2 Individual automated ATC ground systems should, as part of an inter-operable environment, be capable of making the maximum use of codes previously assigned by other units controlling the aircraft concerned; i.e. they should not introduce any code changes or if this is impossible in some circumstances, require only the minimum of changes.
- 6.2.3 Taking into account inter-operability of ATC ground systems within the MID Region with others outside that area and the range of codes which may be utilized under such arrangements, automated ATC ground systems should be capable of performing all system functions related to the use of SSR for any 4-digit identity code.
- 6.2.4 Automated ATC ground systems should be designed to allow the use of a minimum number of codes. The application of sophisticated code correlation methods may reduce the number of codes needed in comparison with those required when simpler methods are used.
- 6.2.5 The processing of SSR data in automated ATC ground systems should be aimed at reducing the need for controller intervention.
- 6.2.6 **Appendix C** and **Appendix D** provide greater detail regarding the implications for automation and the development of automated SSR code assignment systems respectively.

Page 9 June 2015

6.3 ESSENTIAL CAPABILITIES FOR AUTOMATED ATC GROUND SYSTEMS

- 6.3.1 It is essential that automated ATC ground systems be designed to have certain capabilities in common, based on the assumption that:
 - a) the maximum use will be made of previously assigned -codes;
 - b) only where continuing use of previously assigned codes would give rise to ambiguity, new codes will be assigned in accordance with a suitable common SSR code assignment method:
 - c) the prime use of codes will be to facilitate automatic identification, automatic tracking and automatic radar/flight plan data correlation; and
 - d) the differentiation of aircraft essential for the execution of these functions can be achieved through the use of a single, adequately protected code per aircraft.
- 6.3.2 In detail, automated ATC ground systems should be capable of automatic:
 - a) *Exchange of codes:* in particular of timely transmission to adjacent centres concerned of information on the code previously assigned to flights to be transferred.
 - b) Assignment of codes: in all instances where no previous code assignment has been made or where previous assignments are found to be unsuitable.
 - c) Processing of SSR code information, including:
 - i) initiation of automatic tracking of SSR responses;
 Note.— This does not exclude tracking on the basis of primary radar returns in areas where adequate primary coverage is available;
 - ii) determination for each code whether it meets the criteria to be established for unambiguous correlation;
 - iii) recognition of any code duplications affecting correlation;
 - iv) proposing action to controllers to resolve code duplications affecting correlation;
 - v) establishment of initial correlation between real-time radar information and current flight plan information on the basis of decoded SSR replies (including Mode C information). Correlation should be achieved sufficiently in advance of the time at which an aircraft enters the area of responsibility of a centre;
 - vi) maintenance of correlation between real-time radar information and current flight plan information on the basis of decoded SSR replies and/or coincidence of flight plan information (route, heading, altitude) or other distinguishing criteria and radar information:
 - vii) storage of code information until a VSP time at which its activation and protection is desired; and
 - viii) activation of stored information for correlation at a given VSP time and/or within a given airspace.

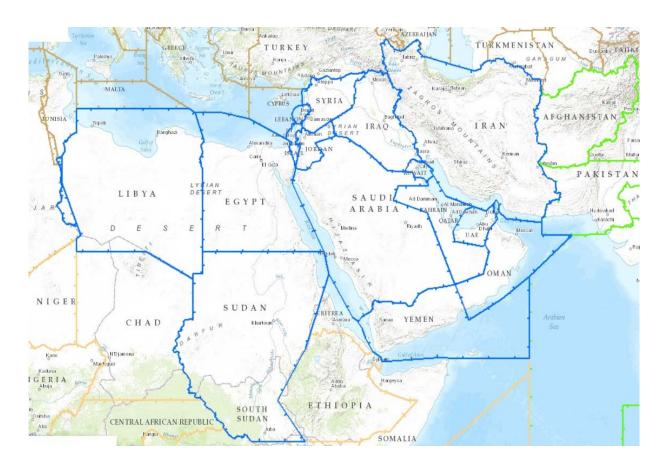
Page 10 June 2015

d) Display of information including:

- i) presentation in a suitable manner of decoded SSR replies and/or correlated flight plan information;
- ii) filtering of information to be displayed on the basis of SSR-derived data (Mode A/C); and
- iii) indication of code duplications.
- e) **Special codes:** immediate recognition of special codes, as specified on a regional or world-wide basis, as well as maintenance of tracking and correlation of aircraft using these codes.
- f) **Recovery from ground system degradation:** in cases of ground system degradation (excluding display component failure) to the extent that essential SSR-derived information is not displayed, automated ATC ground systems should be capable of restoring all essential information within the shortest possible time. Until full serviceability can be restored, the above aim may necessitate suppression of functions of secondary importance.

Page 11 June 2015

APPENDIX A - PARTICIPATING AREAS



Page i June 2015

SSR Code Allocation List

STATE FIR	Domestic Code	Domestic Code	Transit Code	Transit Code
Amman	0400 0477	2400 2477	0700 0777	
	1101 1177			
Baghdad	1300 1377	7400 7477	1001 1077	7200 7277
Bahrain	1200 1277	2700 2777	2200 2277	3200 3277
	2100 2177		2600 2677	4400 4477
Beirut	2500 2577		4300 4377	
Cairo	0600 0677	2700 2777	1600 - 1677	7300 7377
	2300 2377		3300 3377	
Damaseus	3000 3077		5700 5777	
Emirates	0400 0477	1300 1377	0500 0577	3400 3477
	0600 0677	6000 6077	1700 1777	6200 6277
	1101 1177	6100 6177		
Jeddah	0200 0277	4 100 4177	3100 3177	4500 4577
	2500 2577	5000 5077	4200 4277	5200 5277
	3000 3077	5600 5677		
	3500 3577	6300 6377		
Khartoum	1200 1277	6000 6077	0100 0177	
	4600 4677			
Kuwait	0600 0677	3700 3777	1400 1477	
Muscat	4600 4677	6600 6677	4000 4077	4700 4777
	6500 6577			
Sana'a	3700 3777	6100 6177	7001 7077	
Tehran	1101 1177	5600 5677	3600 3677	5400 5177
	1500 1577	6300 6377	5100 5477	
	4100 4177		_	
Tripoli	1300 1377		2001 2077	

SSR Code Reserve list

Domestie	Transit
0001 0077	5300 5377
0300 0377	5500 5577
6700 6777	6400 6477
7100 7177	
7501 7577	
7601 7612 Red Cross/humanitarian	
7613 7677	
7701 7777	

Page ii June 2015

STATE FIR	Domestic Code	Domestic Code	Transit Code	Transit Code
<u>Amman</u>	0400 - 0477	2400 - 2477	0700 - 0777	
	<u>1101 – 1177</u>			
Baghdad	7400 - 7477	1300 - 1377	1001 - 1077	7200 - 7277
<u>Bahrain</u>	2100 - 2177	1200 - 1277	2200 - 2277	2600 - 2677
	2700 - 2777		4400 - 4477	3200 - 3277
<u>Beirut</u>	2500 - 2577		4300 - 4377	
<u>Cairo</u>	0600 - 0677	2300 - 2377	1600 - 1677	3300 - 3377
	<u>2700 – 2777</u>		<u>7300 – 7377</u>	
<u>Damascus</u>	3000 - 3077		<u>5700 – 5777</u>	
Doha TMA	2300 - 2377			
Emirates	0400 - 0477	0600 - 0677	0500 - 0577	1700 - 1777
	6000 - 6077	6100 - 6177	3400 - 3477	6200 - 6277
<u>Jeddah</u>	0100 - 0177	0200 - 0277	3100 - 3177	4500 - 4577
	3500 - 3577	5000 - 5077	5200 - 5277	4200 - 4277
	<u>3000 – 3077</u>	<u>4100 – 4177</u>		
Khartoum	1200 - 1277	5300 - 5377	0100 - 0177	
	<u>5200 – 5277</u>			
<u>Kuwait</u>	0600 - 0677		<u>1400 – 1477</u>	
Muscat	6600 - 6677	6500 - 6577	4000 - 4077	4700 - 4777
	<u>4600 – 4677</u>			
Sana'a	3700 - 3777		<u>7001 – 7077</u>	
<u>Tehran</u>	1101 - 1177	4100 - 4177	3600 - 3677	5100 - 5177
	1500 - 1577	6300 - 6377	5400 - 5477	
	<u>5600 – 5677</u>			
<u>Tripoli</u>	1300 - 1377		4000 - 4077	

SSR Code Reserve list

SSIT COUC RESERVE HIST			
<u>Domestic</u>	<u>Transit</u>		
0001 - 0077	2001 - 2077		
0300 - 0377	<u>5300 – 5377</u>		
<u>6700 – 6777</u>	<u>5500 – 5577</u>		
<u>7100 – 7177</u>	<u>6400 – 6477</u>		
<u>7501 – 7577</u>			
<u>7601 – 7612</u>			
<u>7613 – 7677</u>			
<u>7701 – 7777</u>			

Page iii June 2015

APPENDIX B - GENERAL PROCEDURES FOR SSR CODE ASSIGNMENT

B.1 Retention of previous code

B.1.1 Every endeavour shall be made to retain the code already assigned to the aircraft. This assumes that the code is known at the time of coordination (either by voice coordination or by transmission of an Air Traffic Services (ATS) Interfacility Data Communications (AIDC) message, or an On- Line Data-Interchange (OLDI) or via the pilot) and input into the system if automated. If a code is not already being used by another aircraft flying in an unprotected area and if the code assigned to the aircraft is acceptable for the flight category², the code shall be retained.

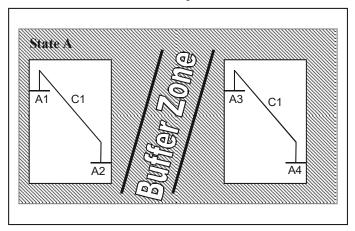
Note.— This should apply if the aircraft comes from an ATSU belonging to the same PA or a unit in another PA, but it may be retained in an area which has no conflicts with the other units in the area.

B.2 Code assignment or re-assignment

B.2.1 The following rules will be applied to departing aircraft within the area of the control unit, or to aircraft whose previously assigned code failed to comply with the rules stated in B.1.1 above and consequently could not be retained:

B.2.2 Where an aircraft remains inside a defined area of the AOR

Directional assignment of a domestic code - Code C1 can be assigned simultaneously to aircraft A1A2 and A3A4. C1 is protected for zone 1 and zone 2:



Note.— Domestic code allocation may be protected by buffer zones of at least 60 NM or separated by another unit. This rule is applicable within States, and also by arrangement between adjacent States. In order to make economic use of this type of allocation the same codes should preferably be disseminated (at most every 120 NM) in different small areas instead of having recourse to allocating codes belonging to an excessive number of different series.

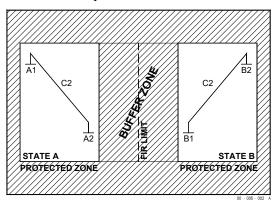
Page iv June 2015

-

Flight category refers to transit, domestic or common pool codes.

B.2.3 Where an aircraft remains inside a State

Code C2 can be assigned simultaneously to aircraft A1A2 and B1B2 from different States A and B. C2 is protected for State A and State B:

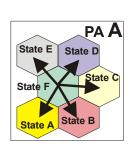


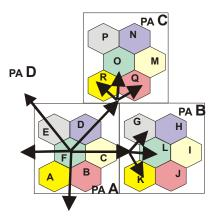
Note.— Domestic code allocation must be protected by buffer zones. Even more than in the case of B.2.2 above; consultation between adjacent States will be necessary to ensure such protection and rationalize excessive domestic code utilization as far as possible.

B.2.4 For an aircraft leaving a State

Transit codes are allocated by the Middle East SSR Code Management Plan to the various States for assignment to this flight category. Transit codes should be retained for the remainder of the flight in all States in the same PA and, if possible, other successive PAs, as agreed and reflected in Part B of the CAL. Transit codes received from a previous unit are maintained provided that they satisfy the assignment criteria.

B.2.4.1 Omni-directional assignment of a transit code

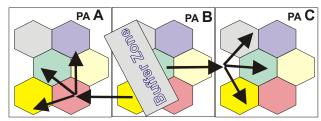




Page v June 2015

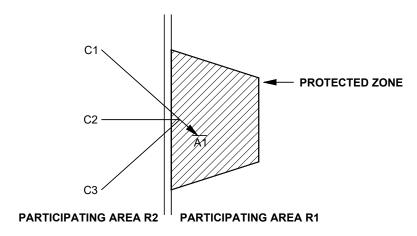
B.2.4.2 Directional assignment of a transit code

Allocated by the Middle East SSR Code Management Plan to the various States for assignment to aircraft under specific conditions: to specific destinations in the same PA or in different PAs; to specific directions of aircraft and/or via specific areas. Special attention shall be given in ensuring that when applying directional assignment of a transit code, no code conflict could occur.



B.2.4.3 Close to PA border, retention of transit codes of other PA

Codes C1, C2 and C3, which belong to R2 transit series are retained until landing at an airport A1 near the border between the two PAs, which is located in a protection area for the codes in question.



00 - 005 - 005 A

B.3 Code occupancy times

B.3.1 In order to ensure uniqueness of the code in the systems concerned by an aircraft, the ICAO MID Regional Office based its calculations on a "protection period" of approximately two hours, when establishing the number and series of transit codes (please see paragraph 4.3.44.3.4). At the same time, the protection period should be reduced when possible, while providing adequate protection (please see paragraph 4.3.34.3.3 b)b). Certain suggestions along these lines will be found below.

B.3.2 Point of time for code assignment to aircraft

Page vi June 2015

In order to economize codes as much as possible, it is recommended that codes be assigned to flights which will be performed in the very near future (when ready for departure, or in flight, about to come under control).

Note.— The ideal moment is the flight activation point in the case of automated systems.

B.3.3 Assignment procedures

Codes are normally assigned according to the earliest time of release (a VSP). However, in units assigning codes manually such sophistication may be cumbersome. When sophisticated systems are not available, cyclical assignment of the codes released should be preferred instead of a systematic return to the beginning of the category.

B.3.4 Release of a code by an aircraft

When a system records an aircraft landing or passing a distant MID PA exit point, the code assigned to the aircraft may be regarded as released and be re-used. In the case of distant MID PA exit point, an additional VSP waiting time, normally thirty minutes, shall be added before re-use. In the event that a code has been assigned to flight that has been cancelled or which will not take place, the code assigned should be released for immediate re-use.

B.3.5 <u>Saturation</u>

When the traffic load is such that no code is available for a given flight category it may be necessary to assign codes in accordance with relaxed rules:

- a) reduced protection times (see B.3.4);
- b) using a different code category using an omni-directional assignment if no more codes for directional assignment

Page vii June 2015

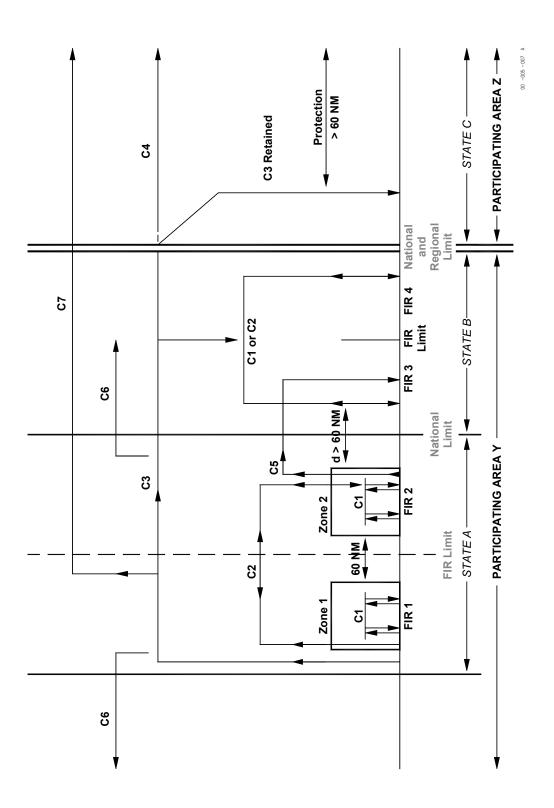
APPENDIX C - IMPLICATIONS FOR AUTOMATION

- C.1 As stated in Appendix B, B.1.1, retention of the code assigned by the previous unit requires foreknowledge, implying capture of the data by the system in the event of automated assignment (direct capture by an AIDC or OLDI message, or indirect by manual input on coordination).
- C.2 Assignment according to flight category implies that the system is capable of analysing the origin and destination of flights. If not, capture of units transferring and accepting, where applicable, may be used. For some cases one may need to process all four data items.
- C.3 As in the case of any problem involving the "queuing management", it is abundantly clear in the light of the previous remarks that the more centralized the allocation-assignment system, the more economical it will be. In other words, the less call there will be for allotment type solutions (provision of sub-banks to decentralized units), and the greater the use made of central assignment in accordance with overall criteria the more economical the system will be.
- C.4 Likewise it has been seen that proper management of the assignment system presupposes knowledge of the actual traffic situation (entry into the system, route, exit from the system-landing etc.). Consequently, it is desirable that the assignment machinery should be linked with the real-time system.
- C.5 A number of examples given in Appendix B show that despite the uniqueness by zone criterion, two codes may be found to be in use simultaneously in the same system (radar range is greater than the 60 NM buffer zone). Accordingly, the correlation systems should at least be capable of accommodating and unambiguously identifying two aircraft responding on the same code separated at the time of correlation by a designated geographical distance which will be a function of the automated system.

Note.— A geographical correlation filter should exist such that correlation will not be achieved if the calculated distance between the flight plan derived position based on estimate information and the SSR response corresponding to the SSR code in the flight plan is more than 30 NM.

Page viii June 2015

C.6 Illustrative diagram for general code allocation and assignment



Page ix June 2015

The following notes relate to the diagram:

Code C1: Domestic code for PA Y (Domestic in STATE A Domestic in STATE B)

These codes can be used inside zone 1, inside zone 2, inside other zones of STATE B, and even inside the whole territory of STATE B if a buffer zone of 60 NM or a FIR separates them.

These codes could be used in PA Z under the same condition of protection against the allocation in STATE B.

Code C2: Domestic code for PA Y (Domestic in STATE A and STATE B)

Condition: a 60 NM buffer zone should be provided between these two assignments.

Code C3: Transit code for PA Y (STATE A)

In general such a code should be assigned to any aircraft originated in STATE A and leaving its boundaries, for overflying STATE B or landing in B.

In general this code may be changed at the entry in PA Z, but it could be retained for an arrival at an aerodrome close to the border and having a protection area of at least 60 NM against any other use in PA Z.

If C3 is planned for transit use from PA Y to PA Z it could be retained inside the whole PA Z.

Code C4: Transit code for PA Z (STATE C)

Such a code will be assigned to any flight whose code cannot be retained and overflying STATE C for a further destination in PA Z.

Code C5: Directional transit code between STATE A FIR2 and STATE B FIR3

C5 should be simultaneously protected in the two FIRs though domestic for PA Y. Such an allocation has the advantage of avoiding assignment of a transit code for such short middle-range flights.

Code C6: Transit code for PA Y

The example given with C6 is a duplication where the directional assignment by STATE A gives a guarantee of no conflicts occurring with the following units.

Code C7: Transit code for use for PA Y (STATE A) and PA Z

C7 which is at least transit in PA Y and having no domestic use in PA Z will be retained in the two areas.

Management of the code baskets for STATE A:

General: Domestic basket : C1, C2

Transit basket : C3, C6

Special: Domestic State A FIR 2 — State B FIR 3 : C5

Transit State A — PA Z : C7

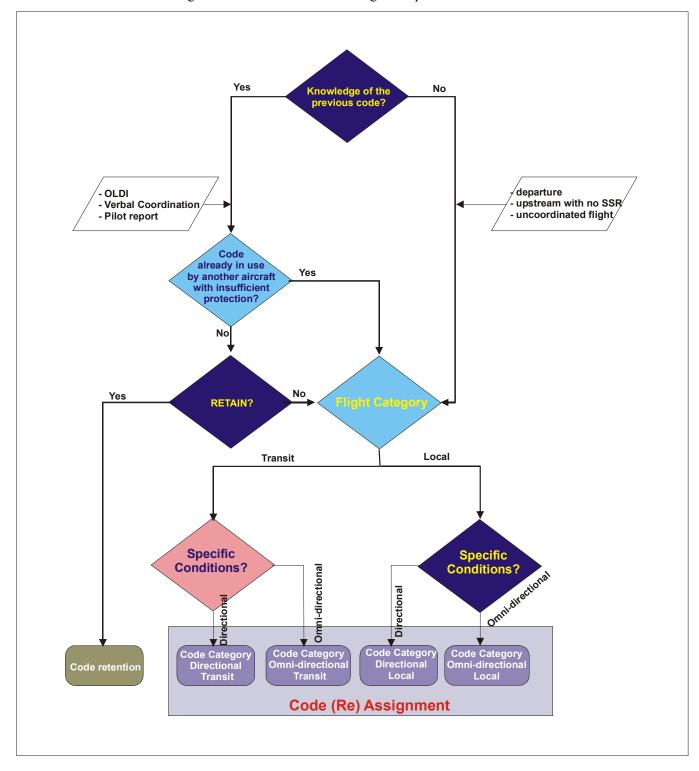
Directional assignment FIR 2 — State B

FIR 1 — Other State of PA Y : C6

Page x June 2015

C.7 Flow Chart

The following chart outlines the retention/assignment procedures described above:



Page xi June 2015

APPENDIX D - DEVELOPMENT OF AUTOMATED SSR CODE ASSIGNEMENT SYSTEMS

- D.1 As computer capabilities could be a limiting factor in code assignment and thus reflect on the code allocation, the following principles for the development of automated SSR code assignment systems should be observed:
 - a) automated systems shall be capable of using code blocks (part of a code series) without getting confused if, in a neighbouring system, other blocks of the same code series (with the same first and second digits) are used;
 - b) automated equipment shall be capable of coping with a limited number of code conflicts rather than preventing code duplications by means of more complicated and less economical code allocation and assignment methods;
 - Note.— It is expected that this feature will become even more important as traffic increases.
 - automated systems shall be capable of assigning codes with reference to the category of a flight, i.e. transit codes shall be assigned to an aircraft engaged in transit flights and domestic codes to an aircraft confined within the smaller area of use reserved for such codes;
 - d) automated systems shall permit the addition of a sophisticated capability of assigning codes with reference to the routing or special code protection required for specific aircraft, especially when this will permit economies in the number of codes required;
 - e) the code assignment logic of an automated system shall not impose any restriction on the free choice of any specific additional codes if this is required to satisfy new requirements;
 - f) automated code assignment systems shall be designed to conform to international cooperative principles and essential capabilities described in this Document.

- END -

Page xii June 2015